

#### LODDON SHIRE COUNCIL

Notice of an Ordinary Meeting of the Loddon Shire Council to be held in the Council Chambers, Serpentine on Tuesday 27 January 2015 at 3pm.

#### **ORDER OF BUSINESS**

1.	APO	LOGIES	3
2.	PREVIOUS MINUTES		
	2.1	CONFIRMATION OF MINUTES	3
	2.2	REVIEW OF ACTION SHEET	3
3.	COU	NCILLORS' REPORTS	4
	3.1	MAYORAL REPORT	4
	3.2	COUNCILLORS' REPORT	4
4.	DEC	SION REPORTS	5
	4.1	FINANCE REPORT FOR THE PERIOD ENDING 31 DECEMBER 2014	5
	4.2	2014-2015 ANNUAL INFRASTRUCTURE PROGRAM AMENDMENT - HOSPITAL AND ALBEI STREET TOWNSHIP STREET IMPROVEMENT PROJECTS	
	4.3	PLANNING PERMIT APPLICATION 4988	8
	4.4	PLANNING PERMIT APPLICATIONS FOR REFUSAL	17
	4.5	ROADSIDE FIREWOOD COLLECTION	20
5.	INFC	PRMATION REPORTS	. 23
	5.1	NEIGHBOURHOOD SAFER PLACES (PLACES OF LAST RESORT) NEWBRIDGE AND DINGEE RECREATION RESERVE ASSESSMENT	
	5.2	EVENT SPONSORSHIP PROGRAM 2014-2015 INTERIM REPORT	26
	5.3	LODDON SHIRE SWIMMING POOL DEVELOPMENT PLAN 2014-2018 INTERIM IMPLEMENTATION PROGRESS REPORT	28
	5.4	QUARTERLY PLANNING ACTIVITY REPORT	30
	5.5	BUILDING DEPARTMENT ACTIVITY STATISTICS: OCTOBER TO DECEMBER 2014	31
	5.6	MUNICIPAL PUBLIC HEALTH AND WELLBEING PLAN 2013 – 2017 – UPDATE ON ACTION PROGRESS TO DATE	
6.	CON	PLIANCE REPORTS	. 46
	6.1	DOCUMENTS FOR SIGNING AND SEALING	46
	6.2	SECTION 86 COMMITTEE OF MANAGEMENT MEMBERSHIP DETAILS- INGLEWOOD LIONS COMMUNITY ELDERLY PERSONS UNITS	
	6.3	SECTION 86 COMMITTEE OF MANAGEMENT MEMBERSHIP DETAILS- WEDDERBURN TOURISM	49
	6.4	SECTION 86 COMMITTEE OF MANAGEMENT MEMBERSHIP DETAILS- BOORT DEVELOPMENT	51
	6.5	SECTION 86 COMMITTEE OF MANAGEMENT MEMBERSHIP DETAILS- BRIDGEWATER ON LODDON MEMORIAL HALL	53
	6.6	SECTION 86 COMMITTEE OF MANAGEMENT MEMBERSHIP DETAILS- INGLEWOOD TOWN	
	6.7	GENERAL VALUATION OF LAND 2016	57
7.	GEN	ERAL BUSINESS	59



8.	CONFIDENTIAL ITEMS	59
----	--------------------	----



#### 1. <u>APOLOGIES</u>

Nil

#### 2. <u>PREVIOUS MINUTES</u>

#### 2.1 CONFIRMATION OF MINUTES

#### **SUMMARY**

Seeking approval of the unconfirmed minutes of the previous Council Forum and Meetings.

Author:	John McLinden - Chief Executive Officer
Council Plan ref:	Core business 8: Compliance
File No:	02/01/001
Attachment:	Nil

#### **RECOMMENDATION**

That Council confirm:

- 1. the minutes of the Council Briefing of 16 December 2014
- 2. the minutes of the Ordinary Council Meeting of 16 December 2014

#### 2.2 REVIEW OF ACTION SHEET

# SUMMARYApproval of Action Sheet.Author:John McLinden - Chief Executive OfficerCouncil Plan ref:Core business 8: ComplianceFile No:02/01/001Attachment:2.2 Action Sheet

#### **RECOMMENDATION**

That Council receive and note the Action Sheet.



#### 3. <u>COUNCILLORS' REPORTS</u>

#### 3.1 MAYORAL REPORT

<u>SUMMARY</u>		
Approval of the Mayoral Report.		
John McLinden, Chief Executive Officer		
Core business 1: Leadership		
02/01/001		
Nil		

#### **RECOMMENDATION**

That Council receive and note the Mayoral Report.

#### 3.2 COUNCILLORS' REPORT

SUMMARY		
Approval of Cour	Approval of Councillors' Reports.	
Author:	John McLinden, Chief Executive Officer	
Council Plan ref:	Core business 1: Leadership	
File No:	02/01/001	
Attachment:	Nil	

#### **RECOMMENDATION**

That Council receive and note the Councillors' Report.



#### 4. **DECISION REPORTS**

#### 4.1 FINANCE REPORT FOR THE PERIOD ENDING 31 DECEMBER 2014

<u>SUMMARY</u>	
This report provid	les Council with financial information for the period ending 31 December 2014.
Author	Kirsten Koch, Management Accountant
Council Plan ref:	Strategic enabler: Sound financial management protocols
File no:	08/06/001
Attachment:	Finance Report for Period Ending 31 December 2014

#### **RECOMMENDATION**

That Council:

- 1. receives and notes the 'Finance Report for the period ending 31 December 2014'
- 2. approves budget revisions included in the report for internal reporting purposes only.

#### **PREVIOUS COUNCIL DISCUSSION**

Council is provided with Finance Reports on a monthly basis.

#### BACKGROUND

The Finance Report for the period ended 31 December 2014 includes standard monthly information about budget variations, cash, investments, interest, debtors and creditors, and provides a comparison of year-to-date actual results to year-to-date budget (by dollars and percentage) and total revised budget (by percentage).

The information is in the format provided in the 2014/15 Budget, and includes operating results, capital expenditure and funding sources.

#### **ISSUES/DISCUSSION**

Nil

#### **COSTS/BENEFITS**

The benefit to Council and the community is that accurate and regular financial reporting is being disclosed.

Provision of financial reports on at least a quarterly basis is a requirement of the Local Government Act.

#### **RISK ANALYSIS**

The provision of regular and accurate finance reports to Council minimises the risk of Council not delivering projects within the approved budget.

#### **CONSULTATION AND ENGAGEMENT**

There has been considerable consultation internally with respective managers in understanding their budget responsibilities and keeping within budgetary constraints.

External engagement with the community was undertaken during the submission period of the budget, and regular reporting provides a mechanism of monitoring the financial outcomes of Council against that expectation.

#### 4.2 2014-2015 ANNUAL INFRASTRUCTURE PROGRAM AMENDMENT - HOSPITAL AND ALBERT STREET TOWNSHIP STREET IMPROVEMENT PROJECTS

SUMMARY		
As a result of completion of detailed site investigations and engineering design works; and due to the subsequent identification of required significant changes in project scope; a combination of budget reallocation and project deferral for the Hospital Street and Albert Street Township Street Improvement projects is being sought.		
Author	David Fry, Manager Infrastructure (Program Development)	
Council Plan ref:	Core business 5: Providing quality infrastructure	
File no:	15/01/001	
Attachment:	Nil	

#### **RECOMMENDATION**

That Council:

- 1. defer delivery of the Albert Street Township Street Improvement project from the 2014-2015 Capital Works Program
- 2. reallocate the Albert Street budget being \$54,900 to the Hospital Street project.

#### PREVIOUS COUNCIL DISCUSSION

The projects referred to in this report are both Township Street Improvement (TSI) projects, approved as part of the 2014-2015 Capital Works Program.

#### BACKGROUND

The budget for these projects was developed based upon preliminary project scopes, prior to the completion of detailed site investigation, survey and engineering design works. The scoping documents for these projects outlined the defect or issue requiring rectification, but until such time that detailed survey and design works were completed, underlying underground drainage limitations and complexities were not obvious; and therefore not included in the initial scope or project budget.

#### **ISSUES/DISCUSSION**

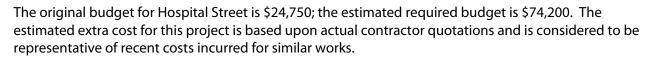
Following the completion of recent detailed survey and design work upon two of the listed TSI projects included within this year's Annual Infrastructure program, being Hospital Street Kerb & Channel and Albert Street Kerb & Channel, significant cost increases have been identified as a result of a requirement to materially amend and expand the associated project scopes.

#### TSI 0393 – Hospital Street, Wedderburn

The original scope for the above project was for the placement of 130m (approx.) B2 Kerb and Channel on the west side of Hospital Street north from Waitchie Street. This work is required so as to prevent water flooding under properties on this side of the road.

Completion of preparatory design work in Hospital Street identified the need to significantly expand the above scope to incorporate underground drainage system improvements further to the south; as well as the installation of a replacement box culvert, including wing walls across Hospital Street. Further improvements to the swale drainage on the Caravan Park side of the road and at point of discharge are also required.

The above additional work is considered necessary to ensure that the precinct drainage capacity can accommodate upstream stormwater discharge from the Wedderburn Pioneer Caravan Park as well as overflow water from the reservoir.



#### TSI 0392 – Albert Street, Pyramid Hill

Completion of detailed survey and design works in Albert Street has highlighted the requirement of significant extra works to successfully address local drainage issues and failing infrastructure.

The initial scope for this project was to replace approximately 250m of existing failed Kerb & Channel, including driveways and pram crossings, between Barber Street and Gregory Street, Pyramid Hill.

Detailed survey and design has identified that without the provision of associated underground drainage to compliment the new Kerb and Channel, ongoing drainage issues will not be resolved.

The value of the required additional works has been estimated at more than \$100,000. These extra underground drainage works would also assist with the drainage in Pyramid Hill to the west of Albert Street.

The original budget for Albert Street is \$54,900 with the revised project estimate now considered to be in the order of \$150,000. It should be noted however that this is a preliminary estimate only and that a detailed cost assessment will be available following completion of all required design works.

Given the identification of the above required project amendments; and in consideration of current budget limitations within the 2014-15 Annual Infrastructure Program, it is proposed that the following amendments be made to facilitate delivery of the Hospital Street TSI project.

It is proposed that the Albert Street K&C project be deferred pending completion of further investigation, detailed design and cost assessment. This will make available an additional \$54,900 within the program, which may subsequently be allocated to account for the expected cost escalation on the Hospital Street project.

#### COSTS/BENEFITS

The above recommendation would ensure that the overall budget within TSI component of the Annual Infrastructure Program area would be maintained. Detailed estimates for Albert Street project could then be prepared in advance of future consideration within next year's or subsequent infrastructure programs.

#### **RISK ANALYSIS**

Of the two projects the Hospital Street project has the higher risk to Council given that it will prevent the flooding of private property.

#### **CONSULTATION AND ENGAGEMENT**

There has been no public consultation carried out for this project.



#### 4.3 PLANNING PERMIT APPLICATION 4988

<u>SUMMARY</u>		
The applicant has requested planning permission for the development of a dwelling at 29 Park St, Bridgewater. There have been two objections to the proposal. It is recommended that the application be refused.		
Author	Tyson Sutton, Manager Planning and Local Laws	
Council Plan ref:	Strategic Platform 2: Grow our population through appropriate development	
File no:	13/02/004	
Attachment:	Planning Permit application and proposed development plans, objections	

#### **RECOMMENDATION**

That Council refuse planning permit application 4988 on the following grounds:

- The proposed development is inconsistent with the objectives and policies contained at Clauses 13.02-1, 15.01–5, 15.03-1, 21.04-1, 21.04-2, 22.01 and 22.02 of the Loddon Planning Scheme.
- The proposed development fails to satisfy the purpose of the decision guidelines of the Heritage Overlay Clause (Clause 43.01) of the Loddon Planning Scheme. In particular:
  - The proposed design and material of the proposed dwelling does not work to conserve and enhance the heritage value of the Bridgewater Township.
  - The proposed design and material of the dwelling is not in keeping with the character and appearance of adjacent buildings and heritage sites.
- The proposal is not consistent with the Land Subject to Inundation Overlay at Clause 44.04. In particular:
  - likely to result in danger to the life, health and safety of the occupants due to flooding of the site
  - o relies on low-level access to and from the site
  - o is likely to increase the burden on emergency services and the risk to emergency personnel
  - o is likely to increase the amount of flood damage to public or private assets.

#### **PREVIOUS COUNCIL DISCUSSION**

Council deferred a decision on this matter at the meeting held 25 November 2014.

#### BACKGROUND

Planning permit application 4988 was submitted on 7 July 2014, for the use and development of a dwelling on a 0.0634ha site, described as Crown Allotment 3, Section 15, Parish of Bridgewater (29 Park St, Bridgewater). The site currently features a small office building.

LODDON SHIRE

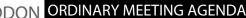




Figure 1: Subject land and surrounds.

The proposed use is defined as a dwelling under the provisions of the Loddon Planning Scheme. A dwelling is a Section 1 use in the Township Zone and does not require a permit subject to the zone, however the land is also covered by a Heritage Overlay (HO) and a Land Subject to Inundation Overlay (LSIO). A permit is required to construct a dwelling under the HO and the LSIO.

The proposed dwelling is a single storey building comprising 4 bedrooms, an open plan kitchen/family/dining room, two bathrooms (including an ensuite), a laundry, a garage and a verandah. The dwelling will be clad in colorbond steel, and the floor level of the dwelling (not including the garage) will be raised 1.5m off the ground.

The proposal will have access to reticulated electricity and telecommunications, town water and sewage.

The surrounding area is characterised by the retail services and dwellings of the Bridgewater Township, as well as the Loddon River which forms the north-west boundary of the site.

The application received 2 objections. One objection was received from the owner of the neighbouring Bridgewater Hotel, with concerns relating to the potential for noise complaints arising from a residential use of the lot. The second submission was received from the North Central Catchment Management Authority, who objected to the proposal on the grounds that:

- The proposed development is inconsistent with the Victorian Planning Scheme Provisions. In
  particular, the proposed development is not consistent with the Victorian Planning Practice Note –
  Applying for a Planning Permit under the Flood Provisions: A guide for Councils, Referral Authorities
  and Applicants. The proposed development:
  - is likely to result in danger to the life, health and safety of the occupants due to flooding of the site
  - o relies on low-level access to and from the site
  - o is likely to increase the burden on emergency services and the risk to emergency personnel
  - o is likely to increase the amount of flood damage to public or private assets.



#### **ISSUES/DISCUSSION**

The proposal requires planning approval as the construction of a building triggers a permit under the Heritage Overlay and the Land Subject to Inundation Overlay.

The responsible authority must decide whether the proposal will produce acceptable outcomes in terms of the State Planning Policy Framework, the Local Planning Policy Framework, the purpose and decision guidelines of the overlays and any other of the other relevant decision guidelines in the Loddon Shire Planning Scheme.

#### The State Planning Policy Framework

The State Planning Policy Framework exists in planning schemes to inform responsible authorities of those aspects of State Planning Policy which they are to take into account and give effect to in administering the Scheme. The State Planning Policy Framework provides a context for spatial planning and decision making for responsible authorities. The following clauses are considered relevant to the application:

Clause 13.02-1 Floodplain Management

The objective of this policy is:

To assist the protection of:

- life, property and community infrastructure from flood hazard
- the natural flood carrying capacity of rivers, streams and floodways
- the flood storage function of floodplains and waterways
- floodplain areas of environmental significance or of importance to river health.

It details the policy of avoidance of the intensification of flooding through inappropriately located uses and developments.

The proposed development of a dwelling on the subject land attempts to address flooding issues through the provisions of substantially elevated floor levels. However it fails to address the risks involved with a lack of access during a flood event and those posed by the volumes and force of water that may move through the site during a major flood. The elevated design of the proposed dwelling will expose the supporting structure of the dwelling to damage from the passage of water and flood borne debris. The development of a dwelling on the subject land is likely to result in risk to life and property and is considered inconsistent with this Clause.

• Clause 15.01 - 5 Cultural Identity and neighbourhood character

The objective of this policy is to recognise and protect cultural identity, neighbourhood character and sense of place. It outlines strategies which detail the importance of managing development to ensure it responds and contributes to the existing sense of place and cultural identity, recognises distinctive urban forms as well as its context, heritage values and built form.

The Township of Bridgewater has been identified as an area with significant cultural heritage due to its identity as an important gold-mining and industrial town with key social functions between 1870 and 1930. The importance of maintaining this identity and cultural heritage has been recognised by the application of the Heritage Overlay to the subject land and the broader area.

The subject land is located in an area made up of the commercial centre of Bridgewater on Loddon with Main Street (Calder Highway) as its spine. It commences at the Loddon River crossing and proceeds in a south-easterly direction to a point just beyond Lyndhurst Street. Whilst generally level, there is a low hill on the south-west side of Main Street dominated by the present Uniting Church and the Coliban Water service tower for the Bridgewater urban area. The river bank is the other important natural feature, being defined on both banks by river red gums and peppercorns.

The town centre does not fall into discrete sections as is often the case but consists rather of a mixture of commercial, residential and public buildings, its distinction arising among other things from the relative absence of post War development.

The objectives and strategies of this Clause will be achieved by encouraging developments that have given regard to surrounding heritage buildings in their design. This entails consideration of design factors including:

- façade articulation and detailing
- window and door proportions
- roof form
- verandahs, eaves and parapets
- materials
- scale and massing.

The proposed development is considered to be inconsistent with the established character of the area and incompatible with the cultural and heritage values of the area within which it is situated. Inconsistencies with the character of the area include wide shallow front façade, dominance of the garage to the streetscape, materials and lack of symmetry in its presentation. The mass of the proposed building on the allotment is also at odds with the heritage values of the area.

The application proposes a building which dominates the site in an area where significant private open space is the norm. The provision of generous yards creates a sense of openness to the precinct and reduces the overall perceived intensity of development. The proposal seeks to maximise the size of the building on the land and in doing so fails to reflect the openness and spaciousness that is a significant characteristic of the area. The proposal represents an intensity of development that cannot reasonably be interpreted from the established character of the area. It is considered to be an overdevelopment of the site.

• Clause 15.03-1 Heritage Conservation

This Clause seeks to ensure the conservation of places of heritage significance. It details policies that encourage appropriate development that respects heritage places and seek to ensure the maintenance and enhancement of an appropriate setting and context for heritage places.

The goal for conservation of Bridgewater as a place of heritage significance has been identified through the application of the Heritage Overlay. The proposed development fails to enhance the heritage value of Bridgewater given that the design of the dwelling does not respect the heritage values of the area and would be detrimental to the maintenance of an appropriate setting and context for surrounding heritage places.

## The Local Planning Policy Framework (LPPF)- including the Municipal Strategic Statement (MSS) and local planning policies

The Municipal Strategic Statement (MSS) is a concise statement of the key strategic planning, land use and development objectives for the municipality and the strategies and actions for achieving the objectives. It furthers the objectives of planning in Victoria to the extent that the State Planning Policy Framework is applicable to the municipality and local issues. It provides the strategic basis for the application of the zones, overlays and particular provisions in the planning scheme and decision making by the responsible authority. The following clauses are considered relevant to the consideration of this application:

• Clause 21.04-1 Community and Settlement



Retaining and attracting population is recognised as a key strategic issue for the Loddon Shire. The objectives for community and settlement include encouraging population growth and encouraging development of attractive and functional townships.

Bridgewater is identified as an area with potential to accommodate population growth and new dwellings. The proposed development will encourage population growth in the township in line with the objectives of this Clause. However, it fails to achieve the objective of encouraging the development of attractive and functional townships.

A significant part of the amenity of the Bridgewater Township is derived from the visual appeal created by the heritage values of its streetscapes. While the subject land is generally considered suitable for residential development the proposed design will detrimentally affect the context of heritage buildings in the immediate area and therefore the heritage values of the precinct.

• Clause 21.04-2 Heritage

This Clause identifies the need to protect heritage places and items. It identifies the importance of their contribution in understanding the past, their role in the character of towns and as attractions for visitors.

Bridgewater plays an important cultural heritage role within the Shire, with a number of historically significant buildings. It is considered that the proposed design has not appropriately responded to the heritage character of the surrounding area and would detrimentally impact on the context in which surrounding and nearby heritage buildings are interpreted.

• Clause 22.01 Heritage

This Clause contains the following objectives:

- To protect and maintain the Shire's local heritage, including Aboriginal and European sites, places and objects.
- To ensure that new uses and developments are of a type which is sympathetic to the historic and architectural integrity, character and appearance of the surrounding buildings, works, site or landscape.
- To recognise the buildings, works, Aboriginal cultural sites and landscapes, which are of local historical and architectural significance, the role they play and the need to ensure their preservation and maintenance.

These objectives are to be achieved through implementing the following policies:

- Local heritage values, landscapes, built character and streetscape of towns will be considered when designing and siting new development. The design of buildings, their mass and scale is important in preserving the historical attributes and visual character of towns. Design of new buildings and additions and alterations to existing buildings in heritage areas should be sympathetic to the streetscape character and built form of the area.
- Proposals for the use and development of land should have regard for local heritage and any comments from Council's Heritage Adviser or any other Council appointed heritage advisory board or committee. Council will consider the comments of their heritage adviser in determining an application in a known or suspected heritage area.
- Preference will be given for renovation and reuse of existing building stock, especially in the main commercial areas, as opposed to the construction of new buildings.
- In determining an application for removal of a heritage building, Council will consider the heritage value of the building itself, and its role in the streetscape, as well as the impact of retaining the building on the amenity of the street and neighbourhood and the economic feasibility of restoration.

- When development is proposed for sites of potential heritage significance, or for sites adjoining sites of potential heritage significance, the design, form and materials of construction should reflect and enhance the character of the heritage site and surrounding sites.
- Proposals for new use and development must consider the Policy References.

The Shire has identified Bridgewater as an important site of cultural heritage values, inclusive of both the history of the town as an important economic and social hub, and a number of historic buildings.

Good quality and sensitive design of infill development in heritage areas is of paramount importance in retaining the historic character of Bridgewater. An important aspect of good design is designing in context and having regard to the site and its surroundings. Consideration should be given to the nature of adjoining and surrounding heritage places and the overall significance and character of the heritage area where it is located

Design for new buildings in heritage areas should derive from an analysis of existing adjacent heritage buildings and the surrounding area. The design should be responsive to this analysis. The proposal does not demonstrate that it derives from any analysis or consideration of the adjacent building or the character of the surrounding area.

The form, massing, height and bulk of the infill building does not reflect the neighbouring heritage buildings. The height and proportions of the new building should reflect the predominant height and proportions of adjacent buildings in the street. The proportions of surrounding buildings emphasise height in relation to width leading to the appearance of tall structures even when only single storey in structure. The proposed design results in an emphasis on the width of the building resulting in a broad squat appearance that is out of character with the area.

The apparent attempt by the applicant to fit the largest possible dwelling on the site has resulted in an appearance of bulk and mass that is at odds with the heritage values of the surrounding area. The scale of the development has resulted in the failure of the proposal to achieve a sense of spaciousness that is a characteristic of the area. Therefore, it could be viewed as an overdevelopment of the site.

The proportion and size of openings in facades, often in association with verandah's create a distinctive street pattern, which are characteristic of a period of architecture. For infill, the rhythm and placement of windows, along with their general shape should relate to characteristics of surrounding heritage buildings. An element of symmetry is evident in surrounding development. This is a result of centrally located doorways and porticos which are generally flanked by windows. In contrast the proposal presents a relatively lopsided appearance and is out of character with the surrounding area.

New building design should relate to and use as reference points, the materials, colour and details of adjacent buildings and the surrounding heritage places. The predominant building material in the immediately surrounding area is brick which is either rendered or left with a natural finish. The application seeks approval for a dwelling that is clad entirely with Colorbond material of an unspecified colour. This material is largely absent from the area and is considered to be out of character. Its use would not result in the sense of substance that is a common element of the buildings in the vicinity of the subject land.

Well into the 20th century, it was common for dwellings to be developed without any on-site parking for vehicles. The provision for cars should reflect the nature of adjoining historic buildings and the area. Existing access points should be utilised where possible including from lane ways. No new crossovers should be accepted.

Across most of Bridgewater, carports and garages are not traditional street elements. For this reason, carports or garages should not be dominant elements in infill development. They should be placed at least one metre behind the main front wall and have a separate roof form. Where possible they should be placed further back.

Location of garages in front of the dwelling or incorporated into the dwelling, as proposed, should be avoided, as there is little opportunity to articulate a garage to respect the street patterning.



Existing access points should be utilised, including from lane ways. No new crossovers should be created. Vehicle crossings can impact on the traditional formation of the road reserve by introducing a non-traditional element into the heritage streetscape.

The design of the proposed dwelling would result in a garage being a significant element in the sites presentation to the street. While the garage is to be accessed from the side of the property as opposed to Park Street, it is still a dominant element of the overall design. As outlined above this is considered to be inappropriate given the absence of this type of feature throughout much of the Bridgewater Township and the heritage precinct in particular.

While it is true that the subject land is removed from the main thoroughfare of Bridgewater and as such acts as a background element to the heritage precinct the significance of the place is in its contribution to spatial context. Inappropriate buildings within a heritage area detract from the context of other buildings and reduce the significance of the precinct as a whole. The site lines to the subject land from the Loddon River Bridge and past the post office mean that the proposed building would become a significant element in the interpretation of the Bridgewater Town Centre and as such would detract from the heritage significance of the area.

The proposal has not adequately responded to the heritage value of the area, and it is seen that the proposed building does not reflect the overall character of the area. While a raised floor does address flood concerns, it is not sympathetic, or work towards preserving the heritage value of the township. Colorbond is not believed to be an appropriate building material, considering the buildings adjacent to the proposal.

• Clause 22.02 Drainage and Flooding

This Clause seeks to ensure appropriate land use and development of flood plains. It details policies that land use and development that would be compromised by flooding, or that would compromise the passage of flood waters or the pursuit of water quality enhancement, will be discouraged from areas documented to be subject to flooding.

The subject land is located in an area in which flood water that has impacted the township is trying to reenter the river channel. The flow of flood water through the site will be restricted by the adjacent railway embankment.

The North Central Catchment Management Authority has objected to the proposed development on the following grounds

The proposed development:

- is likely to result in danger to the life, health and safety of the occupants due to flooding of the site
- relies on low-level access to and from the site
- is likely to increase the burden on emergency services and the risk to emergency personnel
- is likely to increase the amount of flood damage to public or private assets.

The proposed finished floor level of 1500mm above ground level should lift the main body of the dwelling clear of flood water which the North Central Catchment Management Authority have advised may reach approximately 1000mm across the site. However, during a flood event the dwelling is likely to be cut off as a result of flood depths in surrounding streets and the adjacent river; resulting in an increased risk to occupants and additional burdens on emergency services as detailed in the objection from the North Central Catchment Management Authority. It is considered that the proposed development fails to implement the policies detailed in this Clause.

• Clause 65 Decision Guidelines

Clause 65 of the Loddon Planning Scheme identifies the following:



Because a permit can be granted does not imply that a permit should or will be granted. The responsible authority must decide whether the proposal will produce acceptable outcomes in terms of the decision guidelines of this clause.

The decision guidelines of Clause 65 apply to all planning permit applications and provide a generic set of considerations. The considerations include the impact of the development on amenity and the degree of flood risk associated with the location of the development, and how this risk is minimised.

As discussed throughout the body of this report, it is considered that the proposal will cause a detrimental impact on the heritage value of Bridgewater Township, and has a high degree of flood risk. It is noted specifically that while the floor level of the dwelling has been raised in order to mitigate against flooding risk, the design response does not appropriately address the heritage value of the area.

#### **Objections**

The application received two objections. The grounds of objection are as follows:

- The proposed development:
  - is likely to result in danger to the life, health and safety of the occupants due to flooding of the site
  - relies on low-level access to and from the site
  - is likely to increase the burden on emergency services and the risk to emergency personnel
  - is likely to increase the amount of flood damage to public or private assets.
- The development of a dwelling on the land will result in a restriction of trade on the neighbouring hotel through noise complaints.

The grounds of objection relating to flood issues have been addressed elsewhere in this report and are considered a significant impingement on the granting of a planning permit.

Noise complaints arising from the use and development of a dwelling are a significant issue that has seen the closure of a number of live music venues in metropolitan areas. This issue exists to such an extent that it is specifically addressed by the particular provisions contained in all Victorian Planning Schemes. This provision requires a noise sensitive residential use to be designed and constructed to include acoustic attenuation measures that will reduce noise levels inside the buildings to below specified levels. If a permit where to be granted these requirements could be included as a condition on any approval issued.

#### COSTS/BENEFITS

Benefits of the proposal include the expansion of residential development within one of the main Loddon Shire Townships. This in turn has the potential to contribute to local economic prosperity and growth.

Encouragement of appropriate development within the Shire is considered to offer a variety of benefits including population growth, economic diversity and development, infrastructure improvement or increased community and private services.

Conversely, approval of inappropriate development has the potential to detract from residential amenity and precinct attractiveness.

#### **RISK ANALYSIS**

Failure to process planning applications in a timely manner or undertake rigorous assessment of development or works proposals is considered to pose the following risks:

- Barrier to development and associated economic growth within the Shire

- DDON ORDINARY MEETING AGENDA
  - Proliferation of incompatible land use development
  - Council's reputation as a regulatory authority
  - Infrastructure, service provision or regulatory and enforcement pressures
  - Protection of zones to accommodate intended activities or reduction of surrounding property amenity

#### **CONSULTATION AND ENGAGEMENT**

Consultation and engagement with planning permit applicants is routinely conducted at the required periods throughout the assessment and permit approval process.

Following Council's resolution at it November 2014 meeting; to defer a decision until further consultation has occurred with the applicant about the style and size of building that may be acceptable; Council Officers met with the applicant to discuss the proposal. Following this meeting, revised plans were submitted with changes limited to relocation of the garage door from the front to the side of the proposed building.

Whilst it is considered that the applicant has made some attempt to address certain elements of concern as documented in the report above (e.g. symmetry of façade), the degree to which such changes have been made does not materially amend the proposed development or adequately address key issues such as material selection, façade style, building size or flood protection.

Based upon submission of the amended plan and associated conversations, it is considered that the applicant is unwilling to materially amend the proposal to address officers' concerns.



#### 4.4 PLANNING PERMIT APPLICATIONS FOR REFUSAL

SUMMARY		
Recommends refusal of planning applications 4129.1, 4795, 4803 and 4835		
Author	Tyson Sutton, Manager Planning and Local Laws	
Council Plan ref:	Core business 9: Regulation	
File no:	13/02/004	
Attachment:	Nil	

#### **RECOMMENDATION**

#### That Council:

- 1. Refuse planning permit application 4129.1 on the grounds that insufficient information has been provided to allow the proper and thorough assessment of the proposal.
- 2. Refuse planning permit application 4795 as they do not have the consent of the relevant public land manager for the applications being made and have not paid the applicable application fee.
- 3. Refuse planning permit application 4803 as they do not have the consent of the relevant public land manager for the applications being made and have not paid the applicable application fee.
- 4. Refuse planning permit application 4835 on the grounds that insufficient information has been provided to allow the proper and thorough assessment of the proposal.

#### **PREVIOUS COUNCIL DISCUSSION**

Council has not previously discussed this matter.

#### BACKGROUND

This report has been prepared for two reasons. Firstly to address a lack of adequate responses to requests for further information and secondly to address planning permit applications where mandatory application requirements have not been met.

Planning applications are frequently submitted with insufficient information to allow a proper and thorough assessment of the proposal. In such circumstances staff request further information in accordance with Section 54 of the Planning and Environment Act 1987.

Where the information is requested within 28 days of the application being received, the request for further information will include a lapse date. In the case of the applications addressed by this report, the information was requested after 28 days of receipt; therefore despite the applicants' failure to provide the requested information, the applications cannot be lapsed.

The Planning and Environment Act 1987 prescribes what must accompany applications. This includes the relevant application fee and any information required by the planning scheme. Two of the applications which are the subject of this report have failed to provide the prescribed information and pay the relevant fee.

#### **ISSUES/DISCUSSION**

Planning application 4129.1 was received 17 November 2001. The application seeks an amendment to planning permit 4129 to address an issue of non-compliance. Planning permit 4129 was issued on 3 May 2006 allowing the use and development of the land for seasonal accommodation. The planning permit included endorsed plans and contained a condition that required the use and development be in accordance with the plans. However, while the permit was acted upon the development was not undertaken in accordance with the endorsed plans.



After the non-compliance issue was identified the property owner (via a qualified planning consultant) submitted an application to amend the permit; seeking endorsement of alternative plans that reflected the development as it was undertaken.

The plans submitted were of an extremely poor standard and consequently a request for further information was made on 24 March 2011. Requested information included plans and elevations that clearly demonstrated the development. No response was received.

A reminder was sent on 17 April 2014 and to date the additional information has not been received. It is recommended that planning permit application 4129.1 be refused on the grounds that insufficient information has been provided to allow the proper and thorough assessment of the proposal.

Planning application 4795 was received on 24 July 2012 and application 4803 was received 6 August 2012. Both applications seek approval for the development of onsite cabins at the Boort Caravan Park. The Caravan Park is included in the Public Conservation and Resource Zone of the Loddon Planning Scheme which includes the following application requirement:

An application for a permit by a person other than the relevant public land manager must be accompanied by the written consent of the public land manager, indicating that the public land manager consents generally or conditionally either:

- to the application for permit being made
- to the application for permit being made and to the proposed use or development.

Where there is no public land manager, an application for a permit must be accompanied by the written consent of the Secretary to the Department of Environment and Primary Industries.

In this instance the application has not been made by the public land manager and therefore consent to the application is required. While the caravan park manager has consented to the application they are not the "public land manager" as defined by the Loddon Planning Scheme. A public land manager is defined as follows:

The Minister, government department, public authority or municipal council having responsibility for the care or management of public land. In relation to Crown land reserved under an Act and managed or controlled by a committee of management, other than Parks Victoria or a municipal council, it means the Minister administering that Act and does not include the committee of management.

The applicants have not provided the required consent. In both instances a request for payments of fees was made upon receipt of the applications. No fee has been received from either applicant.

It is recommended that planning permit applications 4795 and 4803 be refused as they do not have the consent of the relevant public land manager to the applications being made and have not paid the relevant fee in accordance with the Planning and Environment Act 1987.

Planning permit application 4835 was received on 18 December 2012 seeking approval of a dog breeding establishment in Stoneleigh Road, Marong. The application as received was only a completed application form with no other information. This was the second application for the use and development following the lapse of an application made in 2011.

A request for further information was sent on 18 January 2013 with a response being received 18 February 2013. The additional information contained in the response was not satisfactory. A second request was made on 19 April 2013 seeking clear and accurate plans to demonstrate the proposed development. A response received on 13 June 2013 again failed to provide satisfactory detail to allow thorough and proper assessment of the proposed development.

A dog breeding establishment (Animal Keeping as defined by the Loddon Planning Scheme) is required to operate in accordance with the "Code of Practice for Breeding and Rearing Establishments" (the Code) in accordance with the Domestic Animals Act 1994. The Code sets out the minimum animal husbandry standards for this type of operation. Aside from animal welfare issues, compliance with the Code will assist in minimising the amenity impacts of the proposed use.

Given the paucity of the information provided, it is not possible to determine if the proposed use and development will be compliant with the Code and will therefore operate to a satisfactory standard.

It is recommended that planning permit application 4835 be refused on the grounds that insufficient information has been provided to allow the proper and thorough assessment of the proposal.

#### COSTS/BENEFITS

Nil

#### **RISK ANALYSIS**

Failure to undertake rigorous assessment of development or works proposals is considered to pose the following risks:

- Barrier to development and associated economic growth within the Shire
- Proliferation of incompatible land use development
- Council's reputation as a regulatory authority
- Infrastructure, service provision or regulatory and enforcement pressures
- Protection of zones to accommodate intended activities or reduction of surrounding property amenity.

#### **CONSULTATION AND ENGAGEMENT**

Consultation and engagement with planning permit applicants is routinely conducted at the required periods throughout the assessment and permit approval process.



#### 4.5 ROADSIDE FIREWOOD COLLECTION

<b>SUMMARY</b>		
The collection of firewood on Council controlled roadsides requires consent under the Road Management Act 2004. This report recommends Council halt the practice of allowing roadside Firewood collection.		
Author	Tyson Sutton, Manager Planning and Local Laws	
Council Plan ref:	Core business 8: Compliance	
File no:	14/01/005	
Attachment:	Nil	

#### RECOMMENDATION

That Council declare the collection of firewood from roadsides to be a non-supported activity and refuse the issue of consent for this activity.

#### **PREVIOUS COUNCIL DISCUSSION**

Council has previously discussed this matter at its forum of October 2014.

#### BACKGROUND

In mid-2011 Council commenced issuing permits for collection of firewood from local roads following a decision of the then Department of Sustainability and Environment to cease the practice of providing such approval.

In response to a Council direction in early 2011 staff developed a permit process to facilitate continued access for residents to firewood from roadsides. The process was designed to comply with the requirements of the Road Management Act and to manage risk to the Loddon Shire.

The established process issues approval as a "Works in Road Reserve Permit". Areas available for collection are identified through "Roadside Vegetation Conservation Mapping" undertaken by the North Central Catchment Management Authority. Any roadside with high and medium conservation value is excluded from consideration. Permits are issued for a twelve month period and do not include a limit on the volume of firewood that can be collected.

In response to a request from a Councillor, a review of the existing process has been undertaken and is the basis of this report.

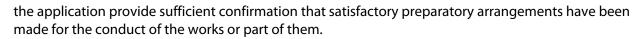
#### **ISSUES/DISCUSSION**

Roadside vegetation has been identified as an opportunity for the supply of firewood for local residents. Other opportunities include collection from private land (for property owners), commercial firewood suppliers and Crown Land firewood coupes.

The conduct of works (including collection of firewood) is a controlled activity within road reserves. Under the provisions of the Road Management Act 2004 (the Act) it is an offence to conduct works on a road (including the road reserve) without the written consent of the coordinating road authority.

Therefore any person collecting firewood from a Council managed road must first obtain permission in writing. The fee for an application for consent is \$66.20 as set by the Road Management (Works and Infrastructure) Regulations 2005.

There is no power within the Act to exempt an individual from the need to obtain written consent for the collection of firewood within a road reserve. However, Council may waive the whole or any part of a fee if it considers that the application and any certificates, endorsements or other documents accompanying



The collection of firewood along roadsides is identified as an activity that carries a degree of inherent risk. The risks identified can be divided into four broad categories being:

- Environmental risk
- Fire risk
- Damage to infrastructure
- Accident risk

#### Environmental risk

Legislation including the Environment Protection and Biodiversity Conservation Act 1999 (Commonwealth), Flora and Fauna Guarantee Act 1988 and Catchment and Land Protection Act 1994 provide for the protection of the environment, and govern activities and actions that may impact upon individual species or habitat.

Council, in issuing consent for firewood collection may carry joint liability under these Acts. It is therefore important that if permits are to be issued that Council undertakes its best endeavours to ensure that collection does not occur in high conservation areas and that applicants are made aware that they have legal obligations under environmental legislation.

Historically, consent for the collection of firewood from roadsides has considered mapping of roadside conservation significance prepared by the North Central Catchment Management Authority. Collection has not been allowed in areas with identified conservation values.

The Road Management Act requires that authorised uses in the road reserved be managed to:

protect and preserve existing significant roadside vegetation and sites of biological significance within the road reserve.

#### Fire risk

The collection of firewood from roadsides has the potential to start grassfires through hot car exhausts and the use of chainsaws, particularly over the summer months.

To ensure the safety of other road users, people engaged in collecting firewood need to keep the roadway clear for other vehicles. It is also considered likely that people will park as close as possible to wood supplies to minimise their need to carry timber. This will require pulling cars onto the shoulder and into the grassed areas with the possibility of starting grass fires from hot exhaust systems. Fire risk also exists from sparks and hot exhausts associated with chainsaws.

#### Damage to infrastructure

Vehicles accessing the roadside for the collection of firewood have the potential to damage infrastructure such as roadside drains, marker posts, signage, edge of seal and road shoulders. While these risks are relatively minor, it may increase maintenance costs to Council and create liabilities under the Road Management Act 2004.

#### <u>Accident risk</u>

The risk of personal injury could be said to be a risk that an individual assumes in the collection of firewood, however, there is also a potential risk to bystanders and passers-by. Examples include vehicular accidents and personal injury.

An individual collecting wood is unlikely to have appropriate training in chainsaw operation, unlikely to use appropriate personal protective equipment, and unlikely to carry public liability insurance to cover any incident that may result from the collection of firewood.

It may be possible to manage the identified risks through conditional consent and restrictions on areas where firewood may be collected. However, to ensure compliance with the conditions of consent and



meet statutory obligations it would be necessary to actively monitor firewood collection and if necessary enforce conditions. This would place a substantial burden on organisational resources.

#### **Options**

Existing legislation requires works in road reserves to be conducted with the prior written consent of the coordinating road authority. The decision to provide consent must be weighed against the risk of the proposed activity. In response to the issue of roadside firewood collection officers have devised the following options:

- 1. Declare the collection of firewood from roadsides to be a non-supported activity and refuse the issue of consent for this activity
- 2. Retain existing process with updated mapping to utilise the latest available information and minimise risk to Council. Application fees shall still apply and applicants will be required to nominate preferred collection locations in consideration of restricted areas i.e. high and medium conservation zones.
- 3. Develop a web based process to provide approval subject to acceptance of standard conditions and restrictions on the roads available for firewood collection. No fee would be associated with such approval and applicants would simply accept applicable terms and print the associated permit approval. Firewood collection should not be permitted on roadsides that have high of medium conservation significance.

#### COSTS/BENEFITS

Any adopted process will result in an administrative cost.

#### **RISK ANALYSIS**

Council may be liable for any loss or damage suffered while a person is operating under consent to collect firewood from a roadside.

#### **CONSULTATION AND ENGAGEMENT**

No public consultation has been undertaken. Management of road reserves is considered to be at the discretion of the co-ordinating road authority.





#### 5. **INFORMATION REPORTS**

#### 5.1 NEIGHBOURHOOD SAFER PLACES (PLACES OF LAST RESORT) NEWBRIDGE AND DINGEE RECREATION RESERVE ASSESSMENT

SUMMARY			
the proposed ado	Provides Council with a briefing on the assessment outcomes; by both CFA and Loddon Shire staff; on the proposed adoption of Loddon Shire Council Neighbourhood Safer Places (NSP's) - Places of Last Resort within the Townships of Newbridge and Dingee.		
Author:	Andrew Hamilton – Emergency Management Co-ordinator		
Council Plan ref:	Core Business 2. – Provision of Wellbeing Services		
File no:	11/01/001		
Attachment:	Notification from CFA on outcome of NSP Assessments Dingee and Newbridge Site Maps		

#### **RECOMMENDATION**

That Council receive and note the attached CFA Neighbourhood Safer Place Assessments (December 2014), which identify the noncompliance of both the Newbridge Recreation Reserve (oval area only) and Dingee Recreation Reserve (oval area only) as Neighbourhood Safer Places under section 50G CFA Act 1958.

#### PREVIOUS COUNCIL DISCUSSION

At its Ordinary Meeting held 23 August 2010, Council adopted a Neighbourhood Safer Place (NSP) – Place of Last Resort Plan (the Plan) which contained various NSP Assessment Criteria. On 11 September 2011, Council endorsed the associated NSP assessment process and resolved to continue identification and assessment of potential sites for registration as NSPs. Once identified, assessment reports for such sites were to be reported back to Council for consideration and endorsement.

At its Ordinary Meeting held 27 August 2012, Council approved further amendments to the Plan, including designation of NSPs at Boort, Bridgewater, Inglewood, Pyramid Hill, Serpentine and Wedderburn. These NSP sites were again confirmed on 23 September 2013, following annual review and Council endorsement of the Plan in accordance with the relevant legislation.

At its Ordinary Meeting held 23 September 2014, Council again reviewed and endorsed the Plan, confirming designation of the existing NSPs at Boort, Bridgewater, Inglewood, Pyramid Hill, Serpentine and Wedderburn. However Council requested that an investigation be conducted for the potential establishment of Neighbourhood Safer Places in the Newbridge and Dingee Townships.

#### BACKGROUND

NSP's and the Plan are direct consequences of the Black Saturday fires and the interim recommendations from the Bushfires Royal Commission. NSP's are legislated under the *Emergency Services Legislation Amendment Act 2009 (Vic) ('ESLA Act")* which amends the *Emergency Management Act 1986 (Vic) ('EM Act")* and the *Country Fire Authority Act 1958 (Vic) ('CFA Act')*.

Councils in Victoria, under the 'ESLA Act 2009' are required to identify, certify, designate, establish and maintain NSP's within their Municipal district.

In response to Council's request for investigation into potential NSP sites within Newbridge and Dingee, consideration was given as to which discrete areas within each township would have the greatest potential to comply with the minimum assessment criteria. Accordingly the recreation reserves within each town were identified as the most logical and suitable potential location for a NSP.

On 9 October 2014, Council's Emergency Management Coordinator, Kim Isbister subsequently requested that the CFA undertake the following NSP assessments:

- Newbridge Recreation Reserve (oval area only)
- Dingee Recreation Reserve (signed as Winzar Recreation Reserve) (oval area only)

#### **ISSUES/DISCUSSION**

In compliance with Section 50G of the CFA Act 1958, the CFA conducted an assessment of both locations in December 2014, subsequently identifying that both reserves are noncompliant under the criteria set by the CFA. The noncompliance was due to the required separation distance between the NSP and the vegetation which presents as a fire hazard to the NSP.

A municipal council must not designate a place as a neighbourhood safer place unless the place has been certified by the CFA under Section 50G (6) CFA Act 1958. Council staff have further identified that both locations do not allow for the appropriate access and egress under the guidelines for council assessment of NSPs, (including disabled access).

In both cases consideration was not given to designation of the buildings located upon the above reserves. This was primarily due to the complexities and risks associated with designating a structure as a component of a NSP including such factors as:

- bushfire rating of potential buildings
- potential requirement for building upgrade works and associated costs
- fire suppression system adequacy
- requirement for 24 hour access
- building and public safety and security
- potential for litigation and risk exposure to Council in event of building fire.

Despite the CFA assessment outcome, Council officers also assessed each potential NSP site above against internal criteria including available access and egress routes, accessibility, defendability and maintainability. In both cases, the above sites were not considered to meet Council assessment requirements.

Given the above it is being recommended that Council receive and note the outcome of the CFA and internal assessment of the above locations, discounting both as potential NSP sites within Loddon Shire.

In respect to the general principle of NSPs, it is becoming increasingly apparent that there may be a misconception amongst the general public that designated NSP's provide an improved level of safety and security in the event of bushfire.

Similarly, it may be believed (incorrectly) that emergency services, Council staff or other service provides will be in attendance at such locations during an emergency, and that assistance and aid shall be available to those residents attending NSP sites.

NSPs are neither relief centres nor fire refuges and should not be treated as such. Operation of NSPs does not include the provision of any services or emergency relief and recovery assistance (e.g. water and food supplies), nor is there any guarantee the emergency services (i.e. CFA) will be in attendance or able to respond to the location during a bushfire event.

As a point of clarity, NSPs are provided as a place of last resort where it becomes evident that all other measures for avoidance, intervention or shelter from an imminent bushfire threat have failed. The assessment applied to potential NSPs predominately focuses on ensuring that appropriate separation distances from fuel loads are provided in the designated area, so as to afford a minimum level of protection from radiant heat.

However, occupation of a NSP still has the potential to expose residents to other environmental factors typically observed during a bushfire, including elevated temperature, smoke, embers and strong winds.



As such, in many circumstances where residents may find themselves in a position where it is too late to evacuate the general area, greater protection and amenity may be afforded to residents by remaining within their residences to shelter from radiant heat, smoke and embers.

Whilst NSPs may form a component an individual's bush fire plan, as the name implies they should be utilised as an area of last resort for the immediate retreat from imminent threat where all other systems or protections are likely to fail. Prior to finding themselves in such a situation, the CFA and Council strongly encourage residents to develop individual bushfire plan encompassing other risk mitigation and avoidance measures such as:

- monitoring of bushfire situation and forecasts (situational awareness)
- advance evacuation/avoidance (leave early leave and live)
- improved property maintenance (risk minimisation)
- on site intervention systems to assist property defence (defendability)
- private bunkers of fire refuges (protection and shelter).

Such measures should always be considered in preference to the reliance on publicly designated NSPs.

Accordingly, it is being recommended that careful consideration be given to the designation of any additional NSPs throughout the municipality. Whilst assessment criteria shall determine the compliance of any potential locations against a minimal protection standard, the proliferation of NSPs across the municipality may contribute to a false sense of security within the community, and subsequent lack of development and reliance on individual bush fire planning measures.

#### COSTS/BENEFITS

Administration of the NSP process requires the allocation of Council and CFA resources to undertake the necessary site assessment as well as preparation of the associated reports and supporting documentation.

Costs of maintaining those NSP's contained within the boundary of recreation reserves is borne by the associated committees of management for these facilities. The remainder of NSP's are located in areas which Council maintain as a matter of routine operations.

#### **RISK ANALYSIS**

At this stage no suitable sites that meet the criteria for NSP in either Newbridge or Dingee have been identified.

#### **CONSULTATION AND ENGAGEMENT**

Determination of the suitability to retain the designated NSP sites has been made in consultation with the CFA.



#### 5.2 EVENT SPONSORSHIP PROGRAM 2014-2015 INTERIM REPORT

SUMMARY		
Provides a summary of allocations made under the 2014-2015 Event Sponsorship Scheme to community groups staging events. These allocations have been made during the period 1 June to 1 October 2014.		
Author	Allan Stobaus, Manager Community and Recreation	
Council Plan ref:	Strategic Platform 4: Make our towns liveable and memorable	
File no:	16/07/009	
Attachment:	Attachment 1: Allocations Summary - LSC Events Sponsorship Scheme : Period 1/7/2014 to 31/12/2014	

#### **RECOMMENDATION**

That Council receive and note the Event Sponsorship Program 2014-2015 interim report.

#### PREVIOUS COUNCIL DISCUSSION

At its February 2014 Ordinary Meeting, Council resolved to implement changes to the application and administration process of the Event Sponsorship Scheme. Specific changes included that:

- 1. Applicants requesting support from the "Loddon Shire Events Sponsorship Scheme" must submit their applications at least 30 days prior to the date of the event to be eligible for funding.
- 2. Officers be given discretionary authority to approve or reject applications under the "Event Sponsorship Scheme in accordance with Council approved guidelines.

#### BACKGROUND

In recognition of the benefits which accrue across the community as a result of community events, the Loddon Shire Council has adopted the following policy for the provision of assistance to community groups organising these events.

The Loddon Shire Council may provide Sponsorship for events that are held within the municipality and that provide important community development opportunities and/or attract a significant number of visiting competitors / participants, officials and families.

The Loddon Shire Events Sponsorship Scheme was initiated in 1999. Since this time approximately \$186,000 has been allocated to Community Groups to promote events held within the municipality.

A summary of the Event Sponsorship Scheme guidelines is as follows:

1. Applications from community groups can be made under one of the two following categories:

- Major Event Category: \$1,000 for events of regional or state significance i.e. state sporting events and/or major festivals that attract a significant number of visitors from outside the region.
- Minor Event Category: \$400 for events of local and sub-regional significance i.e. annual sporting tournaments or local community festivals.

#### 2. Timelines

- Applications must be received at least 30 days prior to the event to be considered for funding.
- Acquittal reports must be received no later than 30 days after the event.

- 3. Events which will not be eligible for funded include:
  - events that promote political or religious ideals
  - applications received less than 30 days prior to the date of the event.
- 4. In exchange for the Loddon Shire Council's support, the community group will:
  - enter into a formal agreement confirming that funds allocated by Council will be spent on advertising and promotion for the event
  - display Loddon Shire Council's banner at the major venue for the duration of the event
  - acknowledge Council's assistance/sponsorship in all printed programs, media and promotional material.

#### **ISSUES/DISCUSSION**

In total 25 applications have been received to date for events to be held during the 2014 – 2015 financial year.

Of these applications nine requested financial assistance from the Major Event Category, with seven applications subsequently allocated full funding of \$1,000.

The two applications that were downgraded were assessed as being "Minor Events" as per the guidelines. The applications that were downgraded from \$1,000 to \$400 are as follows:

- Inglewood Lions Club: "Free Christmas Carols Festival"
- Boort Tourism Group "Luncheon by the Lake".

#### COSTS/BENEFITS

The Event Sponsorship allocations are for promoting events held within the municipality. This promotion is designed to provide the following benefits:

- the attraction of more participants/spectators to events
- economic benefits resulting from increased visitation to Loddon
- the promotion of Loddon's organisations and clubs, both locally and to wider areas.

#### **RISK ANALYSIS**

There is a risk that exists that Council may receive some negative feedback as two applicants have been allocated a lesser amount than requested.

#### **CONSULTATION AND ENGAGEMENT**

Council widely promotes the Events Sponsorship program throughout the municipality.

#### 5.3 LODDON SHIRE SWIMMING POOL DEVELOPMENT PLAN 2014-2018 INTERIM IMPLEMENTATION PROGRESS REPORT

SUMMARY					
Provides an update report on progress made in regard to the recommendations and objectives detailed within Council's Swimming Pool Development Plan 2014-2018.					
Author	Allan Stobaus, Manager Community and Recreation				
Council Plan ref:	Strategic Platform 2: Grow our population through appropriate development				
File no:	16/04/003				
Attachment:	Appendix 1: Summary of progress LSC : 2014-2018 Swimming Pool Development Plan				

#### **RECOMMENDATION**

That Council receive and note the interim progress report regarding delivery of the action items identified within the Loddon Shire Swimming Pool Development Plan 2014-2018.

#### **PREVIOUS COUNCIL DISCUSSION**

In October 2013 Council adopted the Loddon Shire Swimming Pool Development Plan 2014-2018.

#### **BACKGROUND**

In total 12 recommendations have been highlighted for completion in the 2014-2015 financial year. Of these recommendations 11 have been completed and one is currently under construction (due to be completed in February 2015).

A copy of the project register for 2014-2015 as identified within the above plan has been attached for reference.

#### **ISSUES/DISCUSSION**

The projects completed or near completion to date are as follows:

- The installation of new shade structures over the shallow end of the main pools at Mitiamo, Inglewood, Wedderburn, Boort and Pyramid Hill.
- The installation of additional shade structures within the facilities at Boort, Mitiamo, Pyramid Hill and Wedderburn.
- The installation of water features and improved circulation systems to the toddlers' pools at the Inglewood, Mitiamo and Pyramid Hill pools.
- Repainting of the Mitiamo and Pyramid Hill pool shells.
- The construction of a new perimeter fence at the Wedderburn Pool (to be completed in February 2015).
- The installation of an improved and more efficient irrigation system at the Boort Swimming Pool.

Feedback in regard to these initiatives has been extremely positive from the community in general and Unified Community Sport and Leisure (Council's Pool Management Contractor).

#### COSTS/BENEFITS

The estimated final cost of the projects is \$244,819; of this amount \$132,000 was sourced externally with the remaining \$112,819 being contributed by Council. This reflects an overall saving of \$13,184 to Council.



#### **RISK ANALYSIS**

Many of the projects identified for delivery within the pool development plan are intended to improve patron safety and amenity in respect to UV exposure, water quality and general site safety. In addition, significant effort is being made in the renewal and improvement of pool infrastructure.

#### **CONSULTATION AND ENGAGEMENT**

Feedback from pool operational contractors as well as patrons was taken into consideration in developing the pool development plan.



#### 5.4 QUARTERLY PLANNING ACTIVITY REPORT

SUMMARY					
Provides Council with an update on planning applications currently under consideration and a register of planning permits issued between 9 September 2014 and 12 January 2015.					
Author	Tyson Sutton, Manager Planning and Local Laws				
Council Plan ref:	Strategic Platform 2: Grow our population through appropriate development				
File no:	02/01/001				
Attachment:	List of Active Planning Applications List of Applications Approved under Delegation				

#### **RECOMMENDATION**

That Council receive and note the quarterly Planning Activity Report.

#### **PREVIOUS COUNCIL DISCUSSION**

Council is provided with a quarterly report identifying the status of planning applications currently under consideration or those permits which have been issued within the preceding three months.

#### BACKGROUND

The Loddon Shire's Planning Scheme sets out Council's objectives for the Shire with regard to land use and development via the Municipal Strategic Statement and Local Policies, and specifies which uses and developments require planning approval via zones and overlays.

As the responsible Authority it is Loddon Shire Council's duty to administer and enforce its planning scheme.

#### **ISSUES/DISCUSSION**

The associated attachments provide Council with a full list of planning applications currently under consideration and those planning permits issued between 9 September 2014 and 12 January 2015.

#### COSTS/BENEFITS

Encouragement of appropriate development within the Shire is considered to offer a variety of benefits including population growth, economic diversity and development, infrastructure improvement or increased community and private services.

#### **RISK ANALYSIS**

Failure to process planning applications in a timely manner or undertake rigorous assessment of development or works proposals is considered to pose the following risks:

- barrier to development and associated economic growth within the Shire
- proliferation of incompatible land use development
- Council's reputation as a regulatory authority
- infrastructure, service provision or regulatory and enforcement pressures
- protection of zones to accommodate intended activities or reduction of surrounding property amenity.

#### **CONSULTATION AND ENGAGEMENT**

Consultation and engagement with planning permit applicants is routinely conducted at the required periods throughout the assessment and permit approval process.



#### 5.5 BUILDING DEPARTMENT ACTIVITY STATISTICS: OCTOBER TO DECEMBER 2014

<b>SUMMARY</b>						
Provides informat	Provides information on the level of building activity within the municipality					
Author	David Turner, Municipal Building Surveyor					
Council Plan ref:	Core business 8: Compliance					
File no:	13/06/001					
Attachment:	Building Permit Approvals Occupancy Permits Issued Certificates of Final Inspection Issued Graph Sheets of Comparisons- 2011 to 2014 including inspection summary					

#### **RECOMMENDATION**

That Council receive and note the 'Building Department Activity Statistics Report'.

#### PREVIOUS COUNCIL DISCUSSION

Council is provided with a quarterly report regarding building activity statistics within the shire.

#### BACKGROUND

The building department of Loddon Shire provides a range of building advisory and control functions. The role of the Municipal Building Surveyor encompasses the provision of building advice, administration, issuing or review of relevant permits and approvals, advisory and consultancy services as well as performing regulatory administration and enforcement activities.

Capturing and reporting statistics relating to building activity within the shire also forms part of the Municipal Building Surveyor's role. Accordingly this information is provided to Council as an indicator of the local development and investment.

#### **ISSUES/DISCUSSION**

For the period 1 October to 31 December 2014 the available statistics indicates that there has been a reasonable increase in the number of building permits issued and approximately 23% increase in the total value of building works as compared with the previous three (3) months. This increase in value is attributed to some additional developments by Hazeldenes at Prairie.

A comparison with the same period in 2013 indicates an increase in the number of building permits issued along with approximately a 59% higher value of works.

#### COSTS/BENEFITS

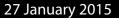
By providing the activity statistics, Councillors are better informed about the level of building activity in the municipality.

#### **RISK ANALYSIS**

Because this report is only providing statistics to Council it is considered that there is no risk involved.

#### **CONSULTATION AND ENGAGEMENT**

No internal or external consultation has to occur for this information to be prepared.





### **Building Permit Approvals**

#### Permits Approved Between 1/10/2014 to 31/12/2014

(NB. Permits issued by Council's Building Surveyor are included in this report if the <u>Approval Date</u> falls within the nominated date range, whereas permits issued by an External (Private) Building Surveyor are included if the <u>External Surveyor Permit Received Date</u> falls within the nominated date range. )

Council Ref. No.

ApprovalDate Project Address

Approval Type

#### **Municipal Building Surveyor**

20140134/0	02-Oct-2014	84 Thomas Road Tar	ndarra	New Building	
Surveyor Reg' No	BS 1383	Works and Class	Shed (Class 10a (Rural Farm Shed - No emplo	oyees))	\$10,000.00
20140131/0	08-Oct-2014	Park Street Bridgewa	ater	New Building	
Surveyor Reg' No	BS 1383	Works and Class	Office (Class 5 (Office Building))		\$105,000.00
20140143/0	08-Oct-2014	19B Haig Street Mitia	amo	Remove Building	
Surveyor Reg' No	BS 1383	Works and Class	Assembly Building (Class 9b (Public Assembl	ly Building))	\$10,000.00
20140144/0	20-Oct-2014	Wedderburn-Serper	tine Road Powlett Plains	New Building	
Surveyor Reg' No	BS 1383	Works and Class	Shed (Class 10a (Private Garage, Carport, Gar	rden Shed))	\$7,400.00
20140126/0	20-Oct-2014	1477 Yorkshire Road	Newbridge	New Building	
Surveyor Reg' No	BS 1383	Works and Class	Mast, Antenna, Tower (Class 10b (Fence, Mas Pool, Retaining or Free standing Wall))	st, Antenna, Swimming	\$90,000.00
20140117/0	20-Oct-2014	15-29 Hospital Stree	t Wedderburn	New Building	
Surveyor Reg' No	BS 1383	Works and Class	Shade Structure (Class 9b (Public Assembly E	3uilding))	\$22,000.00
20140104/0	20-Oct-2014	106-112 Victoria Stre	eet Pyramid Hill	New Building	
Surveyor Reg' No	BS 1383	Works and Class	Shade Structure (Class 9b (Public Assembly E	3uilding))	\$22,990.00
20140105/0	20-Oct-2014	27-29 Glossop Street	t Mitiamo	New Building	

27 January 2015

Surveyor Reg' No	BS 1383	Works and Class	Shade Structure (Class 9b (Public Assembly	Building))	\$30,999.00
20140106/0	23-Oct-2014	11-13 Heales Street	Inglewood	New Building	
Surveyor Reg' No	BS 1383	Works and Class	Shade Structure (Class 9b (Public Assembly	Building))	\$22,990.00
20140107/0	23-Oct-2014	17-21 Peters Street V	Nedderburn	New Building	
Surveyor Reg' No	BS 1383	Works and Class	Shade Structure (Class 9b (Public Assembly	Building))	\$30,990.00
20140103/0	23-Oct-2014	Boort-Pyramid Road	Boort	New Building	
Surveyor Reg' No	BS 1383	Works and Class	Shade Structure (Class 9b (Public Assembly	Building))	\$38,990.00
20140146/0	03-Nov-2014	1975 Boort-Pyramid	Road Durham Ox	Alteration	
Council Ref. No.	ApprovalDate	Project Addr	ess	Approval Type	
Surveyor Reg' No	BS 1383	Works and Class	Assembly Building (Class 9b (Public Asseml	bly Building))	\$41,800.00
20140161/0	10-Nov-2014	319 Boort-Charlton I	Road Boort	New Building	
Surveyor Reg' No	BS 1383	Works and Class	Shed (Class 10a (Private Garage, Carport, G	arden Shed))	\$12,000.00
20140168/0	12-Nov-2014	Stewarts Road Newb	pridge	New Building	
Surveyor Reg' No	BS 1383	Works and Class	Shed (Class 10a (Private Garage, Carport, G	arden Shed))	\$26,950.00
20140178/0	08-Dec-2014	Josephine Drive Wee	dderburn	New Building	
Surveyor Reg' No	BS 1383	Works and Class	Shed (Class 10a (Rural Farm Shed - No emp	loyees))	\$21,980.00
20140181/0	10-Dec-2014	Loddon River Road	'ando	New Building	
Surveyor Reg' No	BS 1383	Works and Class	Shed (Class 10a (Rural Farm Shed - No emp	loyees))	\$25,000.00
20140184/0	17-Dec-2014	12 Railway Drive Ing	lewood	Retention of works & completion	\$10,000.00
Surveyor Reg' No	BS 1383	Works and Class	Shed (Class 8 (Factory, Laboratory))		

	RDINARY MEE	TING AGENDA		27 Jani	uary 2015
SHIRE					2013
20140182/0	22-Dec-2014	Gladfield Road Pyran	nid Hill	New Building	
Surveyor Reg' No	BS 1383	Works and Class	Assembly Building (Class 9b (Public Assemb	oly Building))	\$15,000.00
20140183/0	23-Dec-2014	12 Railway Drive Ingl	lewood	New Building	
Surveyor Reg' No	BS 1383	Works and Class	Shed (Class 10a (Rural Farm Shed - No emp (Wharehouse, Sale of Goods Wholesale))	loyees)); Shed (Class 7b	\$7,166.00
Domest	lic				
20140147/0	23-Oct-2014	86 Richmond Plains-' Wedderburn	Wedderburn Road	New Building	
Surveyor Reg' No	BS 1383	Works and Class	Shed (Class 10a (Private Garage, Carport, Ga	arden Shed))	\$11,000.00
20140155/0	23-Oct-2014	9 Guiney Street Laan	ecoorie	New Building	
Surveyor Reg' No	BS 1383	Works and Class	Detached Garage (Class 10a (Private Garage	e, Carport, Garden Shed))	\$6,190.00
20140142/0	03-Nov-2014	1 O'Brien Street Mitia	amo	New Building	
Surveyor Reg' No	BS 1383	Works and Class	Dwelling (Class 1a (Single Detached House)	))	\$160,170.00
20140152/0	03-Nov-2014	200 Vanston Road Sa	lisbury West	New Building	
Surveyor Reg' No	BS 1383	Works and Class	Shed (Class 10a (Rural Farm Shed - No emp	loyees))	\$14,450.00
20140156/1	10-Nov-2014	12 Bertoli Street Boo	rt	Re-erect Building	
Surveyor Reg' No	BS 1383	Works and Class	Detached Habitable Building (Class 1a (Sing	gle Detached House))	\$10,000.00
20140166/0	17-Nov-2014	96 High Street Wedd	lerburn	New Building	
Surveyor Reg' No	BS 1383	Works and Class	Carport (Class 10a (Private Garage, Carport,	Garden Shed))	\$4,000.00
20140167/1	27-Nov-2014	Oswalds Road Leicha	ardt	New Building	
Council Ref. No.	ApprovalDate	Project Addro	ess	Approval Type	
Surveyor Reg' No	BS 1383	Works and Class	Shed (Class 10a (Private Garage, Carport, Ga	arden Shed))	\$40,000.00
20140172/0	27-Nov-2014	24 Kiniry Street Boor	t	New Building	

DDON OF	rdinary <i>m</i> ei	ETING AGENDA	27 Janu	uary 2015
Surveyor Reg' No	BS 1383	Works and Class	Shed (Class 10a (Private Garage, Carport, Garden Shed))	\$15,000
20140059/0	27-Nov-2014	Old Boort Road We	edderburn New Building	
Surveyor Reg' No	BS 1383	Works and Class	Dwelling (Class 1a (Single Detached House)); Shed (Class 10a (Private Garage, Carport, Garden Shed))	\$45,000
20140082/0	08-Dec-2014	233 Turnbulls Road	d Richmond Plains New Building	
Surveyor Reg' No	BS 1383	Works and Class	Shed (Class 10a (Private Garage, Carport, Garden Shed))	\$23,000
20140175/0	08-Dec-2014	19 Giffard Street No	ewbridge Alteration	
Surveyor Reg' No	BS 1383	Works and Class	Alterations & Additions (Class 1a (Single Detached House))	\$9,500
20140145/0	08-Dec-2014	Calder Highway W	edderburn New Building	
Surveyor Reg' No	BS 1383	Works and Class	Shed (Class 10a (Private Garage, Carport, Garden Shed))	\$26,000
20140185/0	10-Dec-2014	3558 Wimmera Hig	ghway Murphys Creek New Building	
Surveyor Reg' No	BS 1383	Works and Class	Shed (Class 10a (Private Garage, Carport, Garden Shed))	\$30,000
20140165/0	17-Dec-2014	48 Bealiba-Rheola	Road Rheola Remove Building	
Surveyor Reg' No	BS 1383	Works and Class	Dwelling (Class 1a (Single Detached House))	\$4,000
20140174/1	18-Dec-2014	Grisold Road Laane	ecoorie New Building	
Surveyor Reg' No	BS 1383	Works and Class	Shed (Class 10a (Rural Farm Shed - No employees))	\$9,850
20140192/0	22-Dec-2014	Park Street Bridgev	vater Retention of works & completion	
Surveyor Reg' No	BS 1383	Works and Class	Residential Tenancy (Class 1a(A) Unregisterable Movable Dwelling)	\$9,000
20140193/0	23-Dec-2014	47 Hospital Street	Wedderburn Retention of works & completion	
Surveyor Reg' No	BS 1383	Works and Class	Detached Garage (Class 10a (Private Garage, Carport, Garden Shed))	\$6,700

#### **External Building Surveyor**

Non-Domestic

	rdinary me	ETING AGENDA		27 J	anuary 2015
20140128/0	05-Sep-2014	1275 Pyramid Yarra	berb Road Prairie	New Building	
Surveyor Reg' No	BS 25734	Works and Class	Shed (Class 8 (Factory, Laboratory))		\$1,000,000.00
20140132/0	18-Sep-2014	1275 Pyramid Yarra	berb Road Prairie	New Building	
Surveyor Reg' No	BS 25734	Works and Class	Shed (Class 8 (Factory, Laboratory))		\$1,000,000.00
20140141/0	11-Nov-2014	743 Prairie Road Pra	airie	New Building	
Surveyor Reg' No	BS 25734	Works and Class	Shed (Class 8 (Factory, Laboratory))		\$1,000,000.00

Council Ref. No.	ApprovalDate	Project Addr	ess d	Approval Type	
Surveyor Reg' No	BS 25734	Works and Class	Shed (Class 8 (Factory, Laboratory))		\$1,000,000.00
20140179/0	27-Nov-2014	30-32 Kelly Street Py	ramid Hill	Alteration	
Surveyor Reg' No	BSU138 66	Works and Class	Assembly Building (Class 9b (Public Assemb	oly Building))	\$45,000.00
20140180/0	27-Nov-2014	Haig Street Mitiamo		Alteration	
Surveyor Reg' No	BSU138 66	Works and Class	Assembly Building (Class 9b (Public Assemb	ly Building))	\$8,000.00
20140195/1	12-Dec-2014	4562 Calder Highwa	y Inglewood	New Building	
Surveyor Reg' No	BS-U 15547	Works and Class	Retail Shop (Class 6 (Shop, Eating Room, Sho Station))	owroom, Service	\$45,000.00
Domes	tic				
20140150/0		2060 Raywood Durh	am Ox Road Pompapiel	Swimming Pool	
Surveyor Reg' No	BS 1365	Works and Class	Swimming Pool (Class 10b (Fence, Mast, An Retaining or Free standing Wall))	tenna, Swimming Pool,	\$105,283.00
20140136/0	30-Sep-2014	Connors Road Camp	bells Forest	New Building	
Surveyor Reg' No	BS-U 1264	Works and Class	Shed (Class 10a (Rural Farm Shed - No empl	oyees))	\$25,700.00
20140139/0	30-Sep-2014	39 Peppercorn Way	Serpentine	New Building	
Surveyor Reg' No	BS U 22784	Works and Class	Shed (Class 10a (Private Garage, Carport, Ga	arden Shed))	\$11,960.00

27 January 2015

20140160/0	07-Oct-2014	Jennings Street Ingle	wood	Re-erect Building	
Surveyor Reg' No	BS U 1419	Works and Class	Dwelling (Class 1a (Single Detached House))		\$10,000.00
20140151/0	24-Oct-2014	Mysia West Road Mys	sia	New Building	
Surveyor Reg' No	BS 25734	Works and Class	Dwelling (Class 1a (Single Detached House))		\$249,181.00
20140169/0	30-Oct-2014	15 Brooke Street Ingl	ewood	Re-erect Building	
Surveyor Reg' No	BSU 1280	Works and Class	Dwelling (Class 1a (Single Detached House))		\$9,800.00
20140070/0	04-Nov-2014	4 Verdon Street Ingle	wood	New Building	
Surveyor Reg' No	BS U 22784	Works and Class	Shed (Class 10a (Private Garage, Carport, Gar	den Shed))	\$13,774.00
20140170/0	24-Nov-2014	9 Hamiltons Road Bri	dgewater	Swimming Pool	
Surveyor Reg' No	BS 1365	Works and Class	Swimming Pool (Class 10b (Fence, Mast, Anto Retaining or Free standing Wall))	enna, Swimming Pool,	\$28,500.00
20140171/0	24-Nov-2014	Reef Street Wedderb	urn	New Building	
Surveyor Reg' No	BS 25734	Works and Class	Dwelling (Class 1a (Single Detached House)); (Private Garage, Carport, Garden Shed))	: Carport (Class 10a	\$308,600.00
20140116/0	26-Nov-2014	35 Kamarooka Store	Road Kamarooka	New Building	
Surveyor Reg' No	BS U 22784	Works and Class	Shed (Class 10a (Private Garage, Carport, Gar	den Shed))	\$38,045.00
20140188/0	05-Dec-2014	1-3 Reef Street Wedd	lerburn	Re-stump	
Council					
Ref. No.	ApprovalDate	Project Addre	ess A	pproval Type	
Surveyor Reg' No	BS 25734	Works and Class	Alterations & Additions (Class 1a (Single Deta	ached House))	\$13,964.00
20140149/0	11-Dec-2014	2060 Raywood Durha	am Ox Road Pompapiel	New Building	
Surveyor Reg' No	BS 1365	Works and Class	Shed (Class 10a (Private Garage, Carport, Gar	den Shed))	\$61,600.00

20140187/0 15-Dec-2014

21 Kiniry Street Boort

Re-stump



Surveyor Reg' BS No 25734

W

Works and Class Alterations & Additions (Class 1a (Single Detached House))

\$11,950.00

# Total No of Permits for 3 Months = 56 Permits with a value of \$5,961,472.00

Previous 3 month figure = 44 Permits with a value of \$4,622,370.00

For the same period in 2013 the figures were 47 permits with a value of \$3,752,728.00



## Occupancy Permits Issued Between 1/10/2014 and 31/12/2014

(NB. Occupancy Permits issued by Council's Building Surveyor are included in this report if the <u>Completion Date</u> falls within the nominated date range, whereas permits issued by an External (Private) Building Surveyor are included if the <u>Initial Data Entry Date</u> falls within the nominated date

range.)

NOTE \* Occupancy permits only relate to New Construction or Re-erected Dwellings

RBS Permit No, Prop No & Date	Occ. Permit No & Date	Project Address & Owners Name	Project Description(s)	Estimated Value:
1238/20149999/0 10707975 19/10/2013	1238/20149999/0 29/09/2014	91 Malone Street Boort S Chawla and S Daga	New Building: Dwelling	\$265,659.00
1238/20149978/1 31105610 28/01/2014	1238/20149978/1 30/10/2014	111 Lily Street Bridgewater Southern Stockfeeds Pty Ltd	New Building: Shed	\$200,000.00
1238/201400235/0 52834200 15/05/2014	1238/201400235/0 6/11/2014	60 Verdon Street Inglewood DJ & MS Patterson	New Building: Dwelling	\$314,672.00
1238/201400129/0 33201490 25/03/2014	1238/201400129/0 14/10/2014	Kamarooka Store Road Kamarooka AC & V Sproull	New Building: Dwelling	\$269,755.00
1238/20149978/2 31105610 14/05/2014	1238/20149978/2 30/10/2014	111 Lily Street Bridgewater Southern Stockfeeds Pty Ltd	New Building: Shed	\$1,235,000.00
20130043/0 67750800 17/04/2013	20130043/0 3/11/2014	24-32 Wilson Street Wedderburn Loddon Shire Council	Extension: Offices	\$1,780,000.00
20130076/0 15405850 19/08/2013	20130076/0 27/10/2014	Verleys Road Mysia MA & BJ Perryman	New Building: Dwelling	\$390,000.00
20130116/0 67610800 28/08/2013	20130116/0 13/10/2014	St Arnaud Road Wedderburn SM & G Smith	New Building: Dwelling	\$200,000.00
20130161/0 63905620 14/11/2013	20130161/0 1/10/2014	Wedderburn-Serpentine Road Glenalbyn CA Lee	New Building: Dwelling	\$236,500.00
25734/20141070/0 52700090 13/05/2014	25734/20141070/0 13/11/2014	Southey Street Inglewood AP Nevins	New Building: Dwelling	\$261,151.00
1280/20140279/0 52805900	1280/20140279/0 5/11/2014	15 Brooke Street Inglewood	Re-erect Building: Dwelling	\$9,800.00



27 January 2015

30/10/2014

MN & M Klooster

Total No of Occupancy Permits issued = 11 (Previous 3 months =3)

For the same period in 2013 the number was 13



## **Certificates of Final Inspection Issued** Between 1/10/2014 to 31/12/2014

(NB. Final Certificates issued by Council's Building Surveyor are included in this report if the <u>Completion</u> <u>Date</u> falls within the nominated date range, whereas certificates issued by an External (Private) Building Surveyor are included if the <u>Initial Data Entry Date</u> falls within the nominated date range.) <u>NOTE \* Certificates of Final Inspection apply to any building work that does not require an Occupancy Permit.</u>

RBS Permit No, Prop No & Date	Final Certificate No. & Date	Project Address Project	t Description(s)	Estimated Cost:
30656/20140119/0 60301800 23/04/2014	30656/20140119/0 14/08/2014	430 Nine Mile-Woosang Road Richmond Plains	New Building: Shed	\$210,000.00
30656/20140206/0 25313010 06/05/2014	30656/20140206/0 24/09/2014	226 Yarrawalla South Road Yarrawalla	New Building: Shed	\$210,000.00
30656/20140221/0 46911700 15/05/2014	30656/20140221/0 14/08/2014	131 Hangmans Lane Murphys Creek	New Building: Shed	\$270,000.00
30656/20140271/0 56002425 17/06/2014	30656/20140271/0 14/08/2014	Wedderburn-Serpentine Road Powlett Plains	New Building: Shed	\$210,000.00
1363/20140944 26114500 18/08/2014	1363/20140944 17/10/2014	37-43 Kelly Street Pyramid Hill	Demolition: Dwelling	\$18,000.00
1363/20140944 26114505 18/08/2014	1363/20140944 17/10/2014	Unit 2/37-43 Kelly Street Pyramid Hill	Demolition: Dwelling	\$18,000.00
1363/20140944 26114510 18/08/2014	1363/20140944 17/10/2014	Unit 3/37-43 Kelly Street Pyramid Hill	Demolition: Dwelling	\$18,000.00
1363/20140944 26114515 18/08/2014	1363/20140944 17/10/2014	Unit 4/37-43 Kelly Street Pyramid Hill	Demolition: Dwelling	\$18,000.00
BS1274/20102653/0 47004500 23/04/2010	BS1274/20102653/0 17/11/2014	Stanley Street Tarnagulla	New Building: Shed	\$22,169.00
13866-1302038.0 10701000 12/11/2013	13866-1302038.0 15/07/2014	21-25 Armstrong Street Boort	Extension: Public Facilities	\$33,000.00
20120107/0 47100460 07/02/2013	20120107/0 27/11/2014	Burkes Flat-Mcintyre Road Cochranes Creek	Other: Miscellaneous Other: Shed	\$2,500.00
20120129/0	20120129/0	Whittaker Road Boort	New Building: Miscellaneous	\$23,000.00

27 January 2015

Estimated

10615850 05/12/2012

**RBS Permit No**,

SHIRE

06/11/2014

Final Certificate No. & Date

RBS Permit No, Prop No & Date	Final Certificate No. & Date	Project Address	Project Description(s)	Estimated Cost:
20120131/0 31100400 15/11/2012	20120131/0 30/10/2014	Park Street Bridgewater	Demolition: Shade Structure	\$2,500.00
20130154/0 67609800 25/11/2013	20130154/0 01/12/2014	144 Old Boort Road Wedderbu	rn Extension: Dwelling Extension: Alterations & Additions	\$100,000.00
20130157/0 31100400 25/11/2013	20130157/0 30/10/2014	Park Street Bridgewater	Swimming Pool: Swimming Pool	\$64,646.00
20130158/0 31100400 13/11/2013	20130158/0 30/10/2014	Park Street Bridgewater	New Building: Shed New Building: Shed New Building: Shed	\$50,489.00
20130159/0 31100400 25/11/2013	20130159/0 30/10/2014	Park Street Bridgewater	Demolition: Public Facilities	\$3,000.00
20130179/0 25901950 06/02/2014	20130179/0 10/12/2014	Prairie West Road Calivil	New Building: Mast, Antenna, Tower	\$14,000.00
20140009/0 32700100 06/02/2014	20140009/0 22/10/2014	Bridgewater-Serpentine Road Bridgewater	New Building: Shed	\$30,240.00
20140023/0 38500300 31/03/2014	20140023/0 15/10/2014	4816 Loddon Valley Highway Serpentine	New Building: Shed New Building: Shed	\$128,484.00
20140044/0 26102100 10/04/2014	20140044/0 18/12/2014	12 Albert Street Pyramid Hill	Swimming Pool: Swimming Pool	\$7,000.00
20140073/0 10612500 18/06/2014	20140073/0 06/11/2014	180 Boort-Quambatook Road E	Boort Roofed Pergola: Verandah	\$33,200.00
20140093/0 31106300 17/07/2014	20140093/0 08/12/2014	24 Eldon Street Bridgewater or Loddon	n New Building: Shed	\$21,510.00
20140096/0 31100400 30/07/2014	20140096/0 30/10/2014	Park Street Bridgewater	New Building: Public Facilities	\$54,000.00
20140102/0	20140102/0	312 Inglewood-Rheola Road	New Building: Shed	\$31,295.00

**Project Address** 

Project Description(s)

		RY MEETING AGENDA			27 January 2015
	52105900 21/08/2014	29/10/2014	Inglewood		
:	20140115/0 31100400 18/08/2014	20140115/0 30/10/2014	Park Street Bridgewater	Alteration: Public Facilities	\$48,000.00
	RBS Permit No, Prop No & Date	Final Certificate No. & Date	Project Address	Project Description(s)	Estimated
					Cost:
:	20140118/0 31100400 01/09/2014	20140118/0 30/10/2014	Park Street Bridgewater	New Building: Roofed Shelter	<b>Cost:</b> \$46,000.00

# Total No of Certificates of Final Inspection issued = 32 (Previous 3 months = 21

For the same period in 2013 the number was 31

## 5.6 MUNICIPAL PUBLIC HEALTH AND WELLBEING PLAN 2013 – 2017 – UPDATE ON ACTION PROGRESS TO DATE

<b>SUMMARY</b>		
This report is to provide Council with details of actions progressed to date in relation to the Municipal Public Health and Wellbeing Plan 2013-2017.		
Author	Wendy Gladman, Director Community Wellbeing	
Council Plan ref:	Core business 8: Compliance	
File no:	12/01/003	
Attachment:	Municipal Public Health and Wellbeing Plan – Action plan update Jan 2015	

#### **RECOMMENDATION**

That Council receive and note the action progress report associated with the Municipal Public Health and Wellbeing Plan 2013-2017.

## **PREVIOUS COUNCIL DISCUSSION**

Council adopted the 2013-2017 Municipal Public Health and Wellbeing Plan in October 2013.

Action plan progress update provided to Council in June 2014.

#### BACKGROUND

Under the Public Health and Wellbeing Act 2008, Council is required to develop a Municipal Public Health and Wellbeing Plan (the Plan) within twelve months of a general election of Council.

The Plan must include:

- an examination of data about health status and health determinants in the municipality
- identified goals and strategies based on available evidence, creating a local community in which people can achieve maximum health and wellbeing
- provision for the involvement of people in the local community in the development, implementation and evaluation of the Plan
- specifications on how Council will work in partnership with the Department Health and other agencies to accomplish the goals and strategies in the Plan.

Council is required to review the Plan annually, and make amendments if appropriate. Council will be provided with six monthly project updates.

#### **ISSUES/DISCUSSION**

The Plan contains five areas that have been prioritised to improve the health and wellbeing of the Loddon Community:

- 1. promote social connections
- 2. increasing physical activity
- 3. reducing smoking rates and alcohol consumption
- 4. public health protection an disease prevention
- 5. a collaborative and rational system/partnerships of organisations working together towards closing the gaps.

Within these five areas are fifteen key goals with fifty three projects. These projects have been apportioned to responsible officers from each of Council's four directorates. Responsible officers will be involved in developing, leading, partnering or advocating to bring the individual projects to fruition.

The January 2015 action plan update is attached for reference.

#### COSTS/BENEFITS

There are no costs associated with this report.

#### **RISK ANALYSIS**

There are no risks associated with this report.

#### **CONSULTATION AND ENGAGEMENT**

No additional consultation has taken place since the last report to Council.



## 6. <u>COMPLIANCE REPORTS</u>

#### 6.1 DOCUMENTS FOR SIGNING AND SEALING

#### **SUMMARY**

This report provides Council with a list of documents signed and sealed during the month.

Author:	John McLinden - Chief Executive Officer
Council Plan ref:	Core business 8: Compliance
File No:	02/01/001

Attachment:

#### **RECOMMENDATION**

That Council:

- 1. receive and note the 'Document for Signing and Sealing' report
- 2. endorse the use of the seal on the documents listed

#### **PREVIOUS COUNCIL DISCUSSION**

Nil

Nil

#### BACKGROUND

N/A

#### **ISSUES/DISCUSSION**

Amended deed between Loddon Shire Council and Brett Cole regarding bore on his property

Deed of Right of Entry between Loddon Shire Council (mortgagee) and Hay Australia Pty Ltd (mortgagor) and De Lage Landen

Contract 330 Bitumen Sealing Works in Loddon Shire, between Loddon Shire Council and Boral Resources (Vic) Pty Ltd

Deed between Loddon Shire Council and Bridgewater Recreation Reserve regarding standpipe for stock and domestic water

Deed between Loddon Shire Council and Cadelga Pty Ltd for contract 335 – Wedderburn Pioneer Caravan Park Management Services LODDON

ODDON ORDINARY MEETING AGENDA

## 6.2 SECTION 86 COMMITTEE OF MANAGEMENT MEMBERSHIP DETAILS- INGLEWOOD LIONS COMMUNITY ELDERLY PERSONS UNITS

SUMMARY		
This report seeks Council's approval of the membership of Inglewood Lions Community Elderly Persons Units Section 86 Committee of Management.		
Author	Jude Holt, Director Corporate Services	
Council Plan ref:	Strategic Platform 1: Build a network of strong communities	
File no:	02/01/043	
Attachment:	Nil	

#### **RECOMMENDATION**

That Council appoints the names provided in this report as members of the Inglewood Lions Community Elderly Persons Units Section 86 committee of management, effective immediately.

## PREVIOUS COUNCIL DISCUSSION

Council approved the current list of committee members for Inglewood Lions Community Elderly Persons Units Committee of Management on 28 January 2014.

#### BACKGROUND

Current Section 86 committee instruments of delegations include Clause 3.6 which outlines the requirement for nomination and appointment of committee members, which is as follows:

#### Members and Office Bearers of the Committee

At the Annual General Meeting each year nominations shall be called for proposed members of the committee. The committee must then elect from its proposed members the following office bearers:

- President, who shall be Chairperson of the Committee
- Secretary
- Treasurer.

The full list of proposed members must be forwarded to Council for formal appointment at an Ordinary Meeting of Council, in accordance with section 86(2). Until this formal appointment by Council occurs, the previous committee members will continue to hold office.

Clause 3.3 Membership of the committee outlines Council's preferred composition of the committee specific to each delegation, and states that Council seeks to provide broad representation to the committees.

For community based committees, that is at least 6 community representatives.

For organisation based committees, each delegation has a list of organisations that are required to provide representatives for the committee.

#### **ISSUES/DISCUSSION**

Inglewood Lions Community Elderly Persons Units is an organisation based committee with representatives from each of the stakeholder groups . The following is a list of nominated representatives for the committee which meets the minimum requirement:

DON ORDINARY MEET

RDINARY	MEETING	5 AGENI	DA

Name	Position/Community group
Brian Rodwell (President)	Community Representative
Mike Parker	Inglewood & District Health Service
Robert Condliffe (Secretary/Treasurer)	Inglewood Lions Club
Paula Yorston	Loddon Shire Council Community Wellbeing
	Department

The Council representative for this committee is Cr Colleen Condliffe .

## COSTS/BENEFITS

The benefit of this report is that Council has an up to date and accurate record of current committee members to ensure that contact can be made, particularly where Council is requesting committees to comply with reporting requirements under the legislation.

#### **RISK ANALYSIS**

Section 86 Committees act for and on behalf of Council which creates a risk for Council should they ever act outside their delegated authority.

Under Section 86(2) of the Act, "Council may appoint members to a special committee and may at any time remove a member from a special committee".

Council's appointment of committee members, not only satisfies the legislation, but also provides Council with the opportunity to sight the list of committee members before formally appointing them as they are the people that will be operating the committees, and in effect, acting for and on behalf of Council over the course of the year.

#### **CONSULTATION AND ENGAGEMENT**

LODDON SHIRE

ODDON ORDINARY MEETING AGENDA

## 6.3 SECTION 86 COMMITTEE OF MANAGEMENT MEMBERSHIP DETAILS- WEDDERBURN TOURISM

SUMMARY		
This report seeks Council's approval of the membership of Wedderburn Tourism Section 86 Committee of Management.		
Author	Jude Holt, Director Corporate Services	
Council Plan ref:	Strategic Platform 1: Build a network of strong communities	
File no:	02/01/040	
Attachment:	Nil	

#### **RECOMMENDATION**

That Council appoints the names provided in this report as members of the Wedderburn Tourism Section 86 committee of management, effective immediately.

## PREVIOUS COUNCIL DISCUSSION

Council approved the current list of committee members for Wedderburn Tourism Committee of Management on 28 October 2013.

#### BACKGROUND

Current Section 86 committee instruments of delegations include Clause 3.6 which outlines the requirement for nomination and appointment of committee members, which is as follows:

#### Members and Office Bearers of the Committee

At the Annual General Meeting each year nominations shall be called for proposed members of the committee. The committee must then elect from its proposed members the following office bearers:

- President, who shall be Chairperson of the Committee
- Secretary
- Treasurer.

The full list of proposed members must be forwarded to Council for formal appointment at an Ordinary Meeting of Council, in accordance with section 86(2). Until this formal appointment by Council occurs, the previous committee members will continue to hold office.

Clause 3.3 Membership of the committee outlines Council's preferred composition of the committee specific to each delegation, and states that Council seeks to provide broad representation to the committees.

For community based committees, that is at least 6 community representatives.

For organisation based committees, each delegation has a list of organisations that are required to provide representatives for the committee.

#### **ISSUES/DISCUSSION**

Wedderburn Tourism is a community based committees with representation of at least 6 community representatives . The following is a list of nominated representatives for the committee which meets the minimum requirement:

Name	Position/Community group
Robbie Collins	President
Jacquie Stallinga	Vice President



Robyn Vella	Secretary
Karen Fazzani	Treasurer
Barrie Johnson	Committee Member
Brett Jackson	Committee Member
Graham Walker	Committee Member
Jane Rowley	Committee Member
Kevin Brown	Committee Member
Margaret Collins	Committee Member
Pam Collins	Committee Member
Travis Jackson	Committee Member

The Council representative for this committee is Cr Gavan Holt .

#### COSTS/BENEFITS

The benefit of this report is that Council has an up to date and accurate record of current committee members to ensure that contact can be made, particularly where Council is requesting committees to comply with reporting requirements under the legislation.

#### **RISK ANALYSIS**

Section 86 Committees act for and on behalf of Council which creates a risk for Council should they ever act outside their delegated authority.

Under Section 86(2) of the Act, "Council may appoint members to a special committee and may at any time remove a member from a special committee".

Council's appointment of committee members, not only satisfies the legislation, but also provides Council with the opportunity to sight the list of committee members before formally appointing them as they are the people that will be operating the committees, and in effect, acting for and on behalf of Council over the course of the year.

#### **CONSULTATION AND ENGAGEMENT**



#### 6.4 SECTION 86 COMMITTEE OF MANAGEMENT MEMBERSHIP DETAILS- BOORT DEVELOPMENT

<b>SUMMARY</b>	SUMMARY	
This report seeks Council's approval of the membership of Boort Development Section 86 Committee of Management.		
Author	Jude Holt, Director Corporate Services	
Council Plan ref:	Strategic Platform 1: Build a network of strong communities	
File no:	02/01/008	
Attachment:	Nil	

#### **RECOMMENDATION**

That Council appoints the names provided in this report as members of the Boort Development Section 86 committee of management, effective immediately.

#### **PREVIOUS COUNCIL DISCUSSION**

Council approved the current list of committee members for Boort Development Committee of Management on 28 January 2014.

#### BACKGROUND

Current Section 86 committee instruments of delegations include Clause 3.6 which outlines the requirement for nomination and appointment of committee members, which is as follows:

#### Members and Office Bearers of the Committee

At the Annual General Meeting each year nominations shall be called for proposed members of the committee. The committee must then elect from its proposed members the following office bearers:

- President, who shall be Chairperson of the Committee
- Secretary
- Treasurer.

The full list of proposed members must be forwarded to Council for formal appointment at an Ordinary Meeting of Council, in accordance with section 86(2). Until this formal appointment by Council occurs, the previous committee members will continue to hold office.

Clause 3.3 Membership of the committee outlines Council's preferred composition of the committee specific to each delegation, and states that Council seeks to provide broad representation to the committees.

For community based committees, that is at least 6 community representatives.

For organisation based committees, each delegation has a list of organisations that are required to provide representatives for the committee.

#### **ISSUES/DISCUSSION**

Boort Development is a community based committees with representation of at least 6 community representatives . The following is a list of nominated representatives for the committee which meets the minimum requirement:

Name	Position/Community group
Barry Barnes	President
Jim Nolan	Vice President
Rod Poxon	Secretary



Alister McDougall	Treasurer
Barry Kennedy	Committee Member
Honie Tweedle	Committee Member
lan Beattie	Committee Member
John Nelson	Committee Member
Kathryn Lanyon	Committee Member
Ken Loader	Committee Member
Kevin Sutton	Committee Member
Leah Toose	Committee Member
Margaret Nelson	Committee Member
Paul Haw	Committee Member
Sue Forster	Committee Member
Suzi Kirkham	Committee Member

The Council representative for this committee is Cr Neil Beattie .

#### COSTS/BENEFITS

The benefit of this report is that Council has an up to date and accurate record of current committee members to ensure that contact can be made, particularly where Council is requesting committees to comply with reporting requirements under the legislation.

#### **RISK ANALYSIS**

Section 86 Committees act for and on behalf of Council which creates a risk for Council should they ever act outside their delegated authority.

Under Section 86(2) of the Act, "Council may appoint members to a special committee and may at any time remove a member from a special committee".

Council's appointment of committee members, not only satisfies the legislation, but also provides Council with the opportunity to sight the list of committee members before formally appointing them as they are the people that will be operating the committees, and in effect, acting for and on behalf of Council over the course of the year.

#### **CONSULTATION AND ENGAGEMENT**

# 6.5 SECTION 86 COMMITTEE OF MANAGEMENT MEMBERSHIP DETAILS- BRIDGEWATER ON LODDON MEMORIAL HALL

SUMMARY	
This report seeks Council's approval of the membership of Bridgewater on Loddon Memorial Hall Section 86 Committee of Management.	
Author	Jude Holt, Director Corporate Services
Council Plan ref:	Strategic Platform 1: Build a network of strong communities
File no:	02/01/013
Attachment:	Nil

#### **RECOMMENDATION**

That Council appoints the names provided in this report as members of the Bridgewater on Loddon Memorial Hall Section 86 committee of management, effective immediately.

## PREVIOUS COUNCIL DISCUSSION

Council approved the current list of committee members for Bridgewater on Loddon Memorial Hall Committee of Management on 28 January 2014.

#### BACKGROUND

Current Section 86 committee instruments of delegations include Clause 3.6 which outlines the requirement for nomination and appointment of committee members, which is as follows:

#### Members and Office Bearers of the Committee

At the Annual General Meeting each year nominations shall be called for proposed members of the committee. The committee must then elect from its proposed members the following office bearers:

- President, who shall be Chairperson of the Committee
- Secretary
- Treasurer.

The full list of proposed members must be forwarded to Council for formal appointment at an Ordinary Meeting of Council, in accordance with section 86(2). Until this formal appointment by Council occurs, the previous committee members will continue to hold office.

Clause 3.3 Membership of the committee outlines Council's preferred composition of the committee specific to each delegation, and states that Council seeks to provide broad representation to the committees.

For community based committees, that is at least 6 community representatives.

For organisation based committees, each delegation has a list of organisations that are required to provide representatives for the committee.

#### **ISSUES/DISCUSSION**

Bridgewater on Loddon Memorial Hall is a community based committees with representation of at least 6 community representatives . The following is a list of nominated representatives for the committee which meets the minimum requirement:

Name	Position/Community group
Steven Brown	President
Leanne Edwards	Secretary



David Hanna	Treasurer
Alan Downing	Committee Member
Graeme Morse	Committee Member
Jenny Hosking	Committee Member
Jolene Simsen	Committee Member
Katrina Simmons	Committee Member
Leigh Hanna	Committee Member

The Council representative for this committee is Cr Colleen Condliffe .

## COSTS/BENEFITS

The benefit of this report is that Council has an up to date and accurate record of current committee members to ensure that contact can be made, particularly where Council is requesting committees to comply with reporting requirements under the legislation.

## **RISK ANALYSIS**

Section 86 Committees act for and on behalf of Council which creates a risk for Council should they ever act outside their delegated authority.

Under Section 86(2) of the Act, "Council may appoint members to a special committee and may at any time remove a member from a special committee".

Council's appointment of committee members, not only satisfies the legislation, but also provides Council with the opportunity to sight the list of committee members before formally appointing them as they are the people that will be operating the committees, and in effect, acting for and on behalf of Council over the course of the year.

#### **CONSULTATION AND ENGAGEMENT**

## 6.6 SECTION 86 COMMITTEE OF MANAGEMENT MEMBERSHIP DETAILS- INGLEWOOD TOWN HALL

SUMMARY	
This report seeks Council's approval of the membership of Inglewood Town Hall Section 86 Committee of Management.	
Author	Jude Holt, Director Corporate Services
Council Plan ref:	Strategic Platform 1: Build a network of strong communities
File no:	02/01/023
Attachment:	Nil

#### **RECOMMENDATION**

That Council appoints the names provided in this report as members of the Inglewood Town Hall Section 86 committee of management, effective immediately.

#### PREVIOUS COUNCIL DISCUSSION

Council approved the current list of committee members for Inglewood Town Hall Committee of Management on 28 January 2014.

#### BACKGROUND

Current Section 86 committee instruments of delegations include Clause 3.6 which outlines the requirement for nomination and appointment of committee members, which is as follows:

#### Members and Office Bearers of the Committee

At the Annual General Meeting each year nominations shall be called for proposed members of the committee. The committee must then elect from its proposed members the following office bearers:

- President, who shall be Chairperson of the Committee
- Secretary
- Treasurer.

The full list of proposed members must be forwarded to Council for formal appointment at an Ordinary Meeting of Council, in accordance with section 86(2). Until this formal appointment by Council occurs, the previous committee members will continue to hold office.

Clause 3.3 Membership of the committee outlines Council's preferred composition of the committee specific to each delegation, and states that Council seeks to provide broad representation to the committees.

For community based committees, that is at least 6 community representatives.

For organisation based committees, each delegation has a list of organisations that are required to provide representatives for the committee.

#### **ISSUES/DISCUSSION**

Inglewood Town Hall is a community based committees with representation of at least 6 community representatives . The following is a list of nominated representatives for the committee which meets the minimum requirement:

Name	Position/Community group
Don Walker	President
Dona Martin	Vice President

LODDON

DON ORDINARY MEETING AGENDA

Colleen Condliffe	Secretary
Rick Martin	Treasurer
Alan Saunders	Committee Member
Dennis Rodgers	Committee Member
Jan Graham	Committee Member
Karen Akers	Committee Member
Les Miller	Committee Member

The Council representative for this committee is Cr Colleen Condliffe.

## COSTS/BENEFITS

The benefit of this report is that Council has an up to date and accurate record of current committee members to ensure that contact can be made, particularly where Council is requesting committees to comply with reporting requirements under the legislation.

## **RISK ANALYSIS**

Section 86 Committees act for and on behalf of Council which creates a risk for Council should they ever act outside their delegated authority.

Under Section 86(2) of the Act, "Council may appoint members to a special committee and may at any time remove a member from a special committee".

Council's appointment of committee members, not only satisfies the legislation, but also provides Council with the opportunity to sight the list of committee members before formally appointing them as they are the people that will be operating the committees, and in effect, acting for and on behalf of Council over the course of the year.

## **CONSULTATION AND ENGAGEMENT**



#### 6.7 GENERAL VALUATION OF LAND 2016

<u>SUMMARY</u>	
Under Section 6(1) of the Valuation of Land Act 1960 a rating authority is required to give notice of a resolution to undertake a general valuation of land. This report seeks a resolution from Council to satisfy the legislative requirement.	
Author	Jude Holt, Director Corporate Services
Council Plan ref:	Core business 8: Compliance
File no:	09/01/001
Attachment:	Nil

#### **RECOMMENDATION**

That:

- 1. Council resolves to cause a general valuation to be made of the land described below as at the prescribed date of 1 January 2016:
  - a. all rateable land within the Loddon Shire
  - b. all non-rateable leviable land within the Loddon Shire
  - c. all non-rateable leviable land for which the Loddon Shire is responsible for not located within the municipal district.
- 2. the Chief Executive Officer be authorised to notify the Valuer-General and other interested rating authorities in the prescribed form, as per Schedule 1 in the Valuation of Land (General and Supplementary Valuation) Regulations 2003.

#### **PREVIOUS COUNCIL DISCUSSION**

Nil

#### BACKGROUND

Section 6(1) of the Valuation of Land Act 1960 states:

"A rating authority proposing to make a general valuation must give not less than one month's notice of the decision to cause the valuation to be made to:

- *a. every other rating authority interested in the valuation of land in the relevant municipal district; and*
- *b. in the case of a council general valuation or a collection agency general valuation, the valuer-general.*"

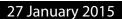
Further, Section 7 of the Valuation of Land Regulations 2014 states:

"Notice given under Section 6(1) of the Act of a decision to cause a general valuation to be made must be given in the form in Schedule 2."

## **ISSUES/DISCUSSION**

In the past, authorities that have been notified are:

- Valuer-General Victoria
- State Revenue Office
- North Central Catchment Management Authority
- Buloke Shire
- Central Goldfield Shire



- City of Greater Bendigo
- Gannawarra Shire
- Mount Alexander Shire
- Northern Grampians Shire
- Shire of Campaspe
- Coliban Water
- Grampians Wimmera Mallee Water
- Goulburn Murray Water

It is intended to retain this list for the 2016 valuation.

#### COSTS/BENEFITS

There are no direct costs associated with this report.

### **RISK ANALYSIS**

By resolving to undertake a general valuation, Council is complying with the legislative requirement outlined in the Valuation of Land Act 1960.

#### **CONSULTATION AND ENGAGEMENT**

Consultation will be limited to the Valuer-General Victoria and the rating authorities named in this report.



## 7. <u>GENERAL BUSINESS</u>

## 8. CONFIDENTIAL ITEMS

Closing of Meeting to the Public

#### **RECOMMENDATION**

That the meeting be closed to the public.

## **NEXT MEETING**

The next Ordinary Meeting of Council will be held on 24 February at Serpentine commencing at 3pm.